

ISSUE	REVISION	DATE
28	DA RFI	20.03.23
29	REVISED DA RFI	21.03.23
30	REVISED DA RFI	30.03.23
31	REVISED DA RFI	13.04.23
32	REVISED DA RFI	14.04.23
33	PRELIMINARY DA MOD PLAN	21.11.23
34	SITE PLAN AND STAGING UPDATES	24.11.23
35	DA MINOR CHANGE	28.11.23
36	STAGING AND DRIVEWAY UPDATE	29.11.23



PROJECT DESCRIPTION SOLANA AGNES WATER

DRAWING SITE PLAN

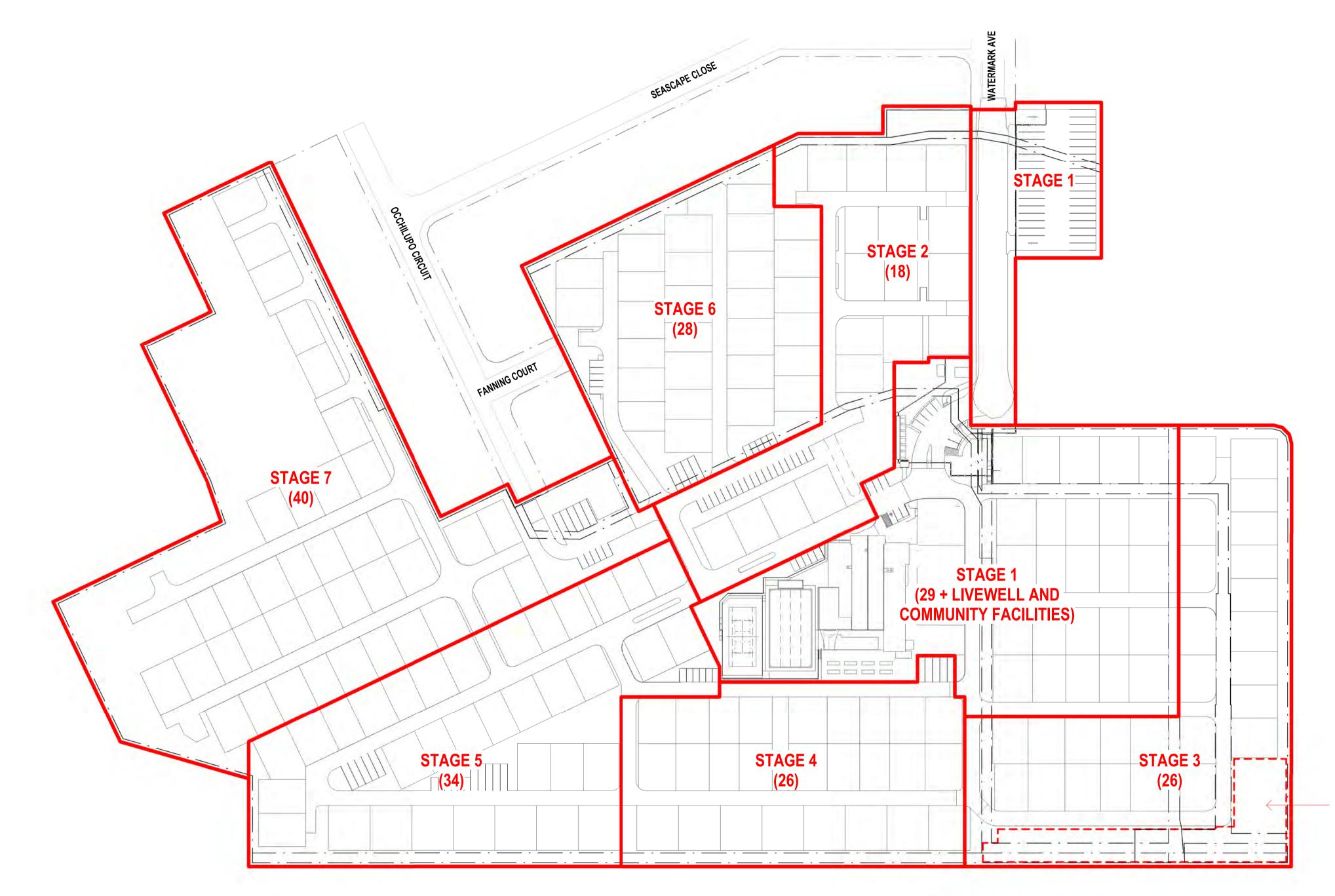
LOT 3 SP221743 BAL MEDIUM RISK HAZARD

- 4.5m SEPARATION TO LOT WIDTHS FOR RISING MAIN. LOCATION TO BE CONFIRMED

LEGE	ND	
<u>LOT ΤΝ</u> ΤΟΤΑΙ	(PES SITE AREA 105 319m ²	
SITE C		
	ATION CENTRE TBC	
	IAL HOUSE DESIGNS	
	(16m WIDE x 19m DEEP)	TOTAL = 1
	ROSELLA (16m WIDE x 19m DEEP) OR (16.8m WIDE x 18m DEEP)	TOTAL = 19
	COCKATOO (13.5m WIDE x 19m DEEP)	TOTAL = 1
	FANTAIL (13.5m WIDE x 19m DEEP)	TOTAL = 1
	KOOKABURRA (12m WIDE x 19m DEEP)	TOTAL = 7
NEW H	OUSE DESIGNS	
	MONARCH (15.5m WIDE x 19m DEEP) OR (16.8m WIDE x 18m DEEP)	TOTAL = 6
	WREN (13.3m WIDE x 19m DEEP)	TOTAL = 16
	ROSELLA 2.0 (15m WIDE x 19m DEEP)	TOTAL = 63
	GREY HERON (14.3m WIDE x 19m DEEP)	TOTAL = 18
	COCKATOO (13.5m WIDE x 19m DEEP)	TOTAL = 28
	KOOKABURRA (12m WIDE x 19m DEEP)	TOTAL = 39
\bigotimes	SPECIAL LOT	TOTAL = 2
(CAR I RV PA	DR PARKS 66 RATIO REQUIRED 1 PER 10 SITES	
	Y PARKS 2 GER PARKS 1 L 126	
	 ATINGS AND FIRE BUFFER RAN SP221743 - HIGH RISK HAZARD MEDIUM / HIGH RISK 50M BU ACCORDANCE WITH THE AS BAL RATING BAL19 'SCRUB' 19-<28M BAL29 'SCRUB' 13-<19M BAL40 'SCRUB' 9-<13M BAL-FZ <9M 	FFER ZONE IN
ABBR MSB PMT	REVIATIONS MAIN SWITCHBOARD PADMOUNT TRANSFORMER	

NOTES

SCALE DATE DRAWN BY 1:1000@A1 29.11.23 SW JOB No. REVISION DRAWING No. 20200070 WD-001 36



ISSUE	REVISION	DATE
11	MINOR CHANGE UPDATE	17.01.23
12	DA RFI	20.03.23
13	REVISED DA RFI	21.03.23
14	REVISED DA RFI	30.03.23
15	REVISED DA RFI	13.04.23
16	REVISED DA RFI	14.04.23
17	SITE PLAN AND STAGING UPDATES	24.11.23
18	DA MINOR CHANGE	28.11.23
19	STAGING AND DRIVEWAY UPDATE	29.11.23





PROJECT DESCRIPTION SOLANA AGNES WATER

DRAWING STAGING PLAN

NOTES

REFER TO CURRENT SURVEY DOCUMENTS FOR DETAILS. REFER TO CURRENT CIVIL DOCUMENTS FOR DETAILS.

REFER TO CURRENT ELECTRICAL DRAWINGS FOR DETAILS.

CONTOURS SHOWN ILLUSTRATE EXISTING SITE LEVELS PER CONTOUR & DETAIL SURVEY, DWG NO. XXX DATED XXX BY XXX

LEGEND

STAGING PLAN

STAGE 1 - 29 LOTS + COMMUNITY FACILITIES 15 VISITOR PARKS + 38 RV PARKS + 2 BUGGY PARKS + 1 MANAGER PARK

STAGE 2 - 18 LOTS 24 VISITOR PARKS + 0 RV PARKS

STAGE 3 - 26 LOTS 0 PARKS

STAGE 4 - 26 LOTS 0 PARKS

STAGE 5 - 34 LOTS 12 VISITOR PARKS + 10 RV PARKS

STAGE 6 - 28 LOTS 10 VISITOR PARKS + 4 RV PARKS

STAGE 7 - 40 LOTS 5 VISITOR PARKS + 5 RV PARKS

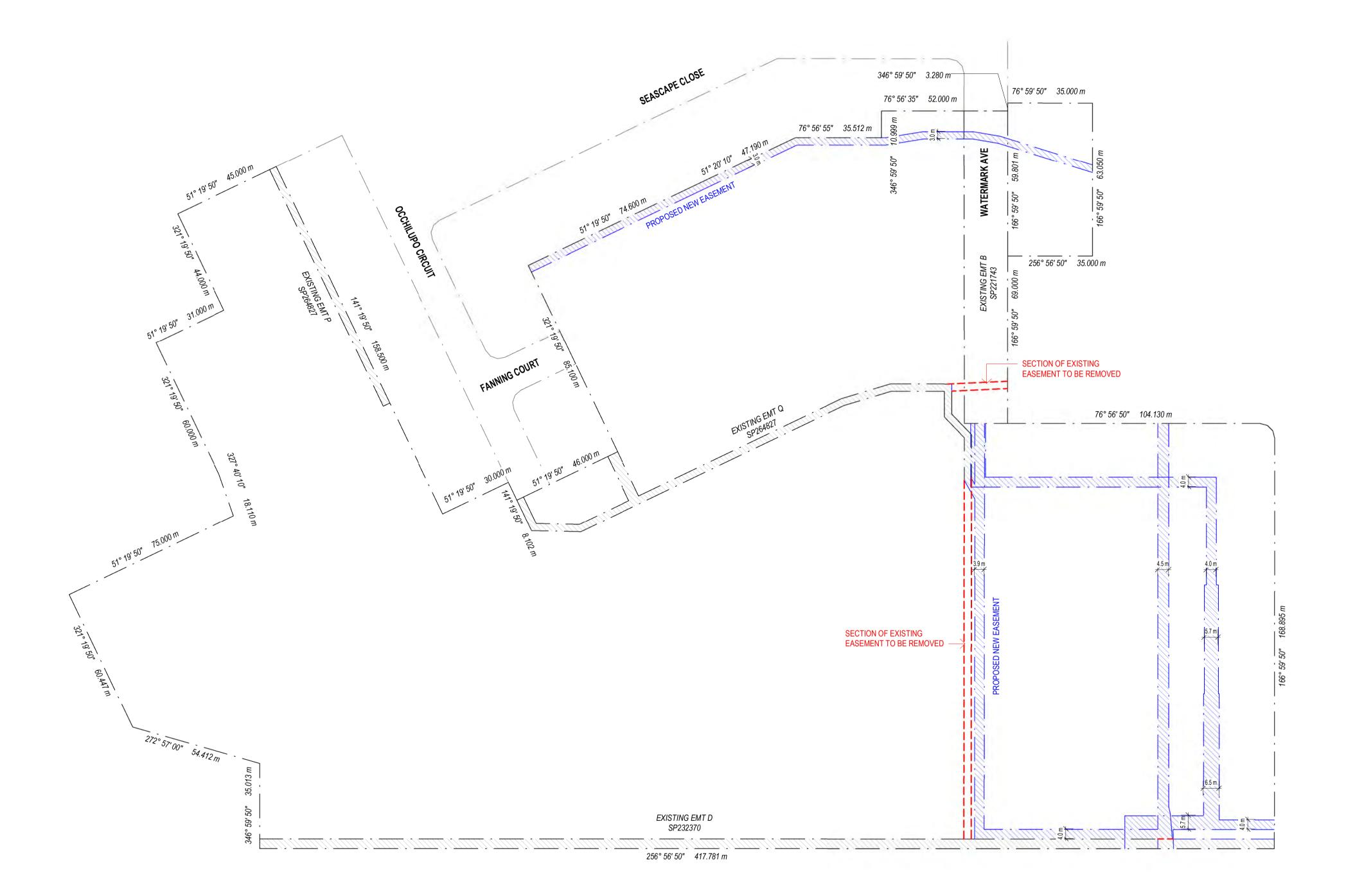
TOTAL LOTS = 201 TOTAL RV PARKS = 57 RV PARKS TOTAL VISITOR PARKS = 66 VISITOR PARKS TOTAL BUGGY PARKS = 2 BUGGY PARKS TOTAL MANAGER PARKS = 1 MANAGER PARK

ABBREVIATIONS

DETENTION BASIN TO BE CONSTRUCTED AS PART OF STAGE 1

> SCALE DATE DRAWN BY 1:1000@A1 29.11.23 GG JOB No. DRAWING No. REVISION 20200070 WD-020 19

DRAWING TO BE VIEWED & PRINTED IN COLOUR






ISSUE REVISION 1 DA MINOR CHANGE

suite 1, level 13, 46 edward st, brisbane qld 4000 p 07 3062 2998 / abn 85 637 227 153 / www.cpoarchitects.com.au

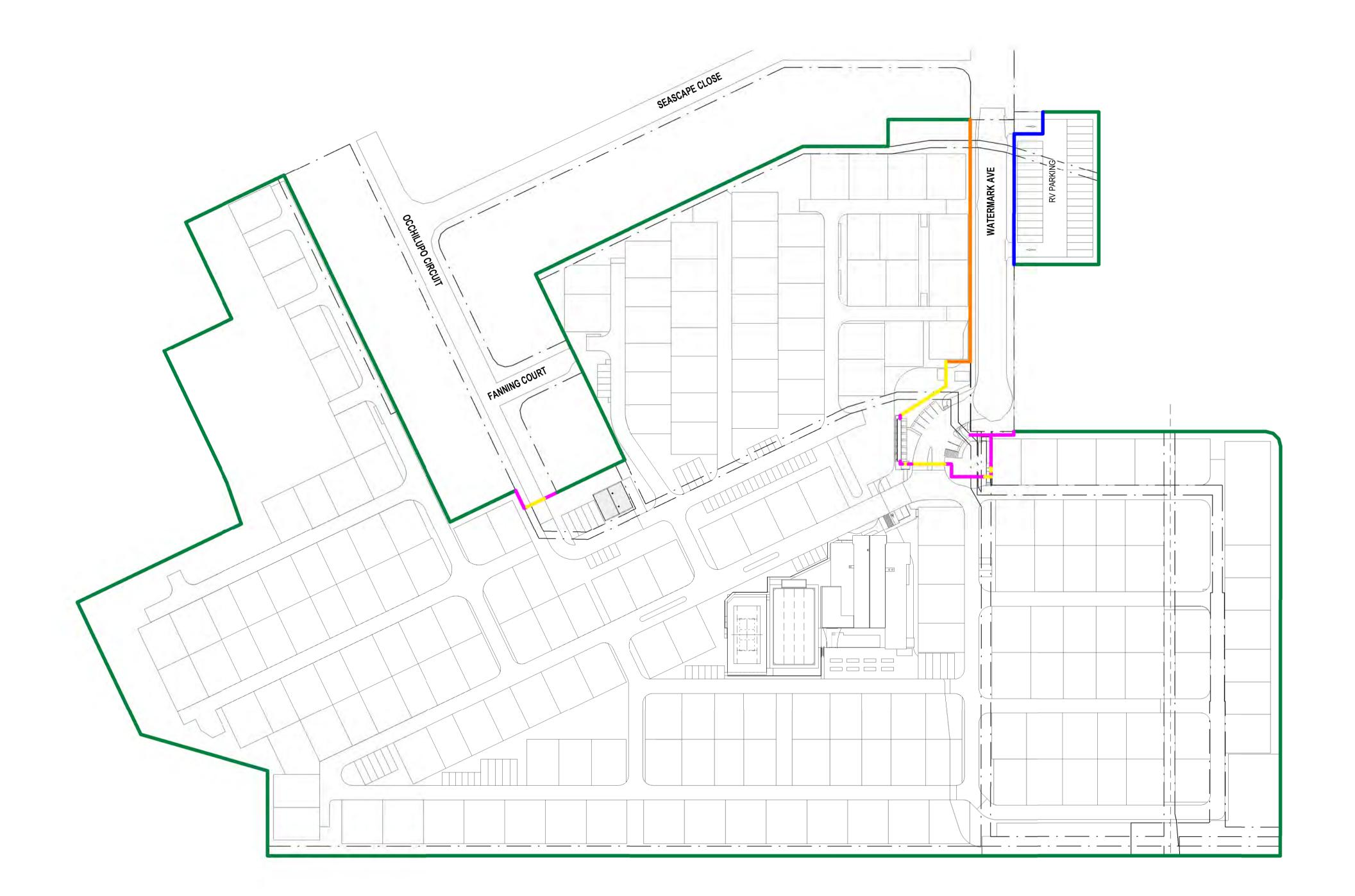


PROJECT DESCRIPTION SOLANA AGNES WATER

DRAWING EASEMENT PLAN



SCALE DATE DRAWN BY AS SHOWN 28.11.23 SL JOB No. DRAWING No. REVISION 20200070 WD-025



ISSUE	REVISION	DATE	
4	SALES OFFICE & WORKSHOP REVISIONS	11.08.21	
5	WD LOT ALLOCATED SITE PLAN + ENTRY DETAILS	07.03.22	
6	WD LOT ALLOCATED SITE PLAN + ENTRY DETAILS	17.03.22	
7	UPDATED MASTER PLAN SET	18.10.22	
8	MINOR CHANGE UPDATES	21.12.22	
9	MINOR CHANGE UPDATE	17.01.23	
10	DA MINOR CHANGE	28.11.23	



suite 1, level 13, 46 edward st, brisbane qld 4000 p 07 3062 2998 / abn 85 637 227 153 / www.cpoarchitects.com.au



PROJECT DESCRIPTION SOLANA AGNES WATER

DRAWING FENCING PLAN

NOTES

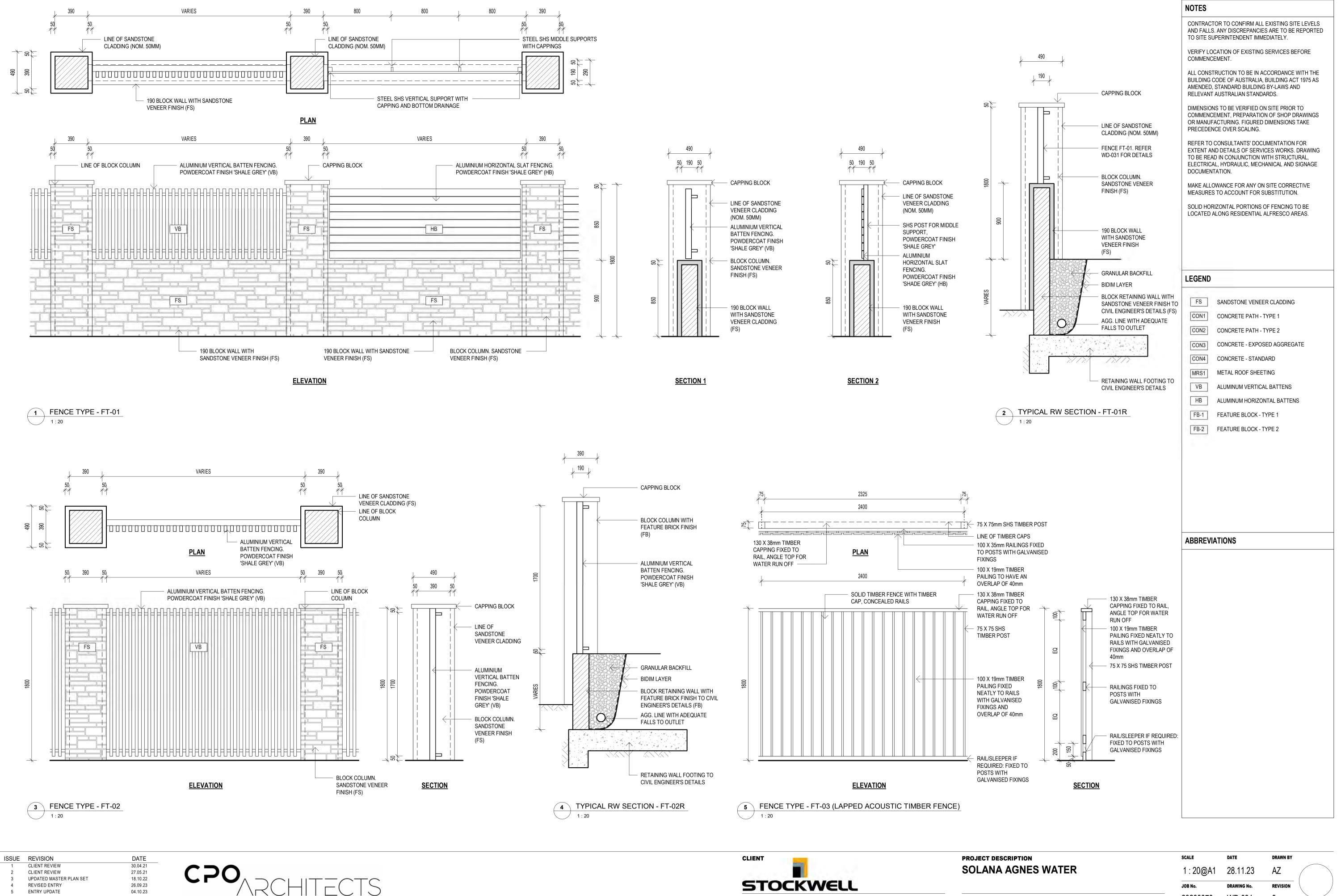
BAL REQUIREMENTS FOR FENCING TO BE CONFIRMED. REFER TO CURRENT SURVEY DOCUMENTS FOR DETAILS. REFER TO CURRENT CIVIL DOCUMENTS FOR DETAILS. REFER TO CURRENT ELECTRICAL DRAWINGS FOR DETAILS.

LEGEND FENCING TYPES TYPE 01 FENCE (FT-01) TYPE 02 FENCE (FT-02) TYPE 03 FENCE (FT-03) - ACOUSTIC TYPE 04 FENCE (FT-04) TYPE 05 FENCE (FT-05) •••••• INDICATES CHANGE OF FENCE TYPE EXTENTS OF FENCING TO ACT AS RETAINING (R)

ABBREVIATIONS

DRAWING TO BE VIEWED & PRINTED IN COLOUR

SCALE DATE DRAWN BY 1:1000@A1 28.11.23 ΑZ JOB No. DRAWING No. REVISION 20200070 WD-030 10



2		
3	UPDATED MASTER PLAN SET	
4	REVISED ENTRY	
5	ENTRY UPDATE	
6	FENCING AND ENTRY UPDATE	
7	RV PARKING FENCING UPDATE	
8	FENCING AND ENTRY UPDATE	
9	DA MINOR CHANGE	

04.10.23

05.10.23

30.10.23

28.11.23

suite 1, level 13, 46 edward st, brisbane qld 4000 p 07 3062 2998 / abn 85 637 227 153 / www.cpoarchitects.com.au


LOCATION LOT 300 ROUND HILL ROAD, AGNES WATER, QLD 4677

DRAWING **TYPICAL FENC**

N	
ES	WATER

CING	DETAIL	S
		. U

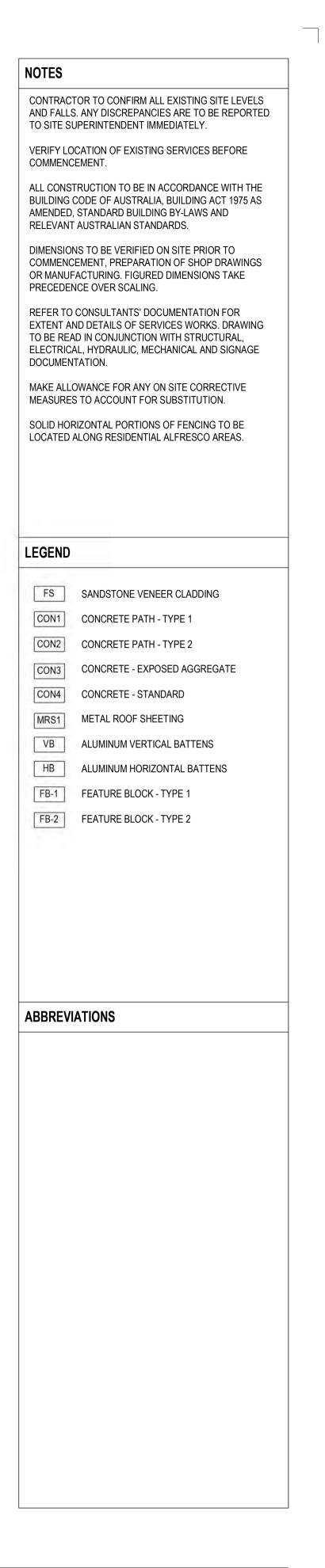
20200070 WD-031



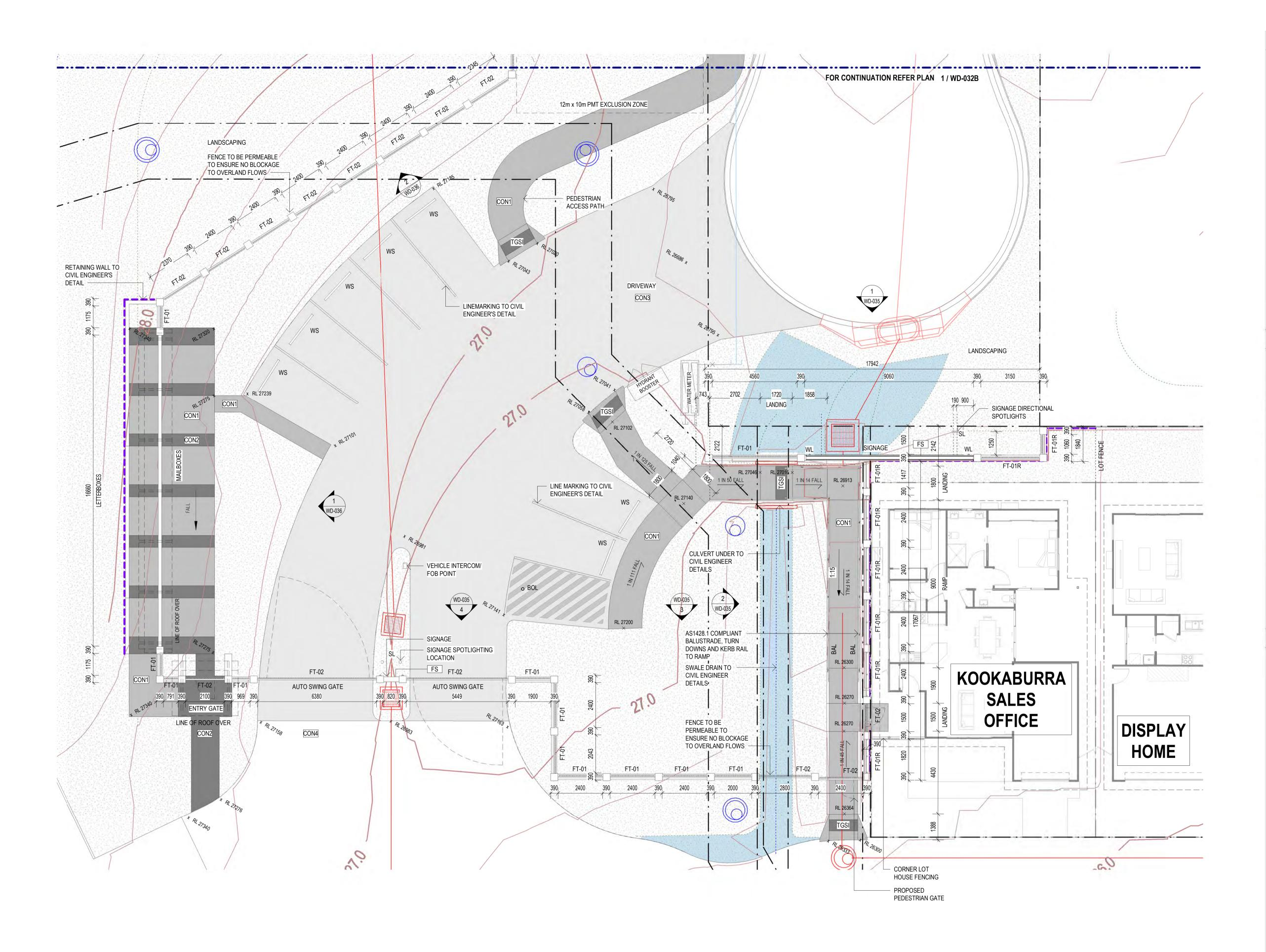
PROJECT DESCRIPTION SOLANA AGNES WATER

DRAWING **TYPICAL FENCING DETAILS**

LOCATION LOT 300 ROUND HILL ROAD, AGNES WATER, QLD 4677



DATE SCALE DRAWN BY 1 : 20@A1 28.11.23 SL REVISION JOB No. DRAWING No. 20200070 WD-031B



ISSUE	REVISION	DATE
6	UPDATED MASTER PLAN SET	18.10.22
7	MINOR CHANGE UPDATES	21.12.22
8	REVISED ENTRY	26.09.23
9	ENTRY UPDATE	04.10.23
10	FENCING AND ENTRY UPDATE	04.10.23
11	RV PARKING FENCING UPDATE	05.10.23
12	FENCING AND ENTRY UPDATE	30.10.23
13	HYDRANT BOOSTER UPDATE	01.11.23
14	DA MINOR CHANGE	28.11.23

CLIENT STOCKWELL LOCATION LOT 300 ROUND HILL ROAD, AGNES WATER, QLD 4677

PROJECT DESCRIPTION SOLANA AGNES WATER

DRAWING

EXTERNAL WORKS PLAN - MAIN ENTRY

NOTES

CONTRACTOR TO CONFIRM ALL EXISTING SITE LEVELS AND FALLS. ANY DISCREPANCIES ARE TO BE REPORTED TO SITE SUPERINTENDENT IMMEDIATELY.

VERIFY LOCATION OF EXISTING SERVICES BEFORE COMMENCEMENT.

ALL CONSTRUCTION TO BE IN ACCORDANCE WITH THE BUILDING CODE OF AUSTRALIA, BUILDING ACT 1975 AS AMENDED, STANDARD BUILDING BY-LAWS AND RELEVANT AUSTRALIAN STANDARDS.

DIMENSIONS TO BE VERIFIED ON SITE PRIOR TO COMMENCEMENT, PREPARATION OF SHOP DRAWINGS OR MANUFACTURING. FIGURED DIMENSIONS TAKE PRECEDENCE OVER SCALING.

REFER TO CONSULTANTS' DOCUMENTATION FOR EXTENT AND DETAILS OF SERVICES WORKS. DRAWING TO BE READ IN CONJUNCTION WITH STRUCTURAL, ELECTRICAL, HYDRAULIC, MECHANICAL AND SIGNAGE DOCUMENTATION.

MAKE ALLOWANCE FOR ANY ON SITE CORRECTIVE MEASURES TO ACCOUNT FOR SUBSTITUTION.

SOLID HORIZONTAL PORTIONS OF FENCING TO BE LOCATED ALONG RESIDENTIAL ALFRESCO AREAS.

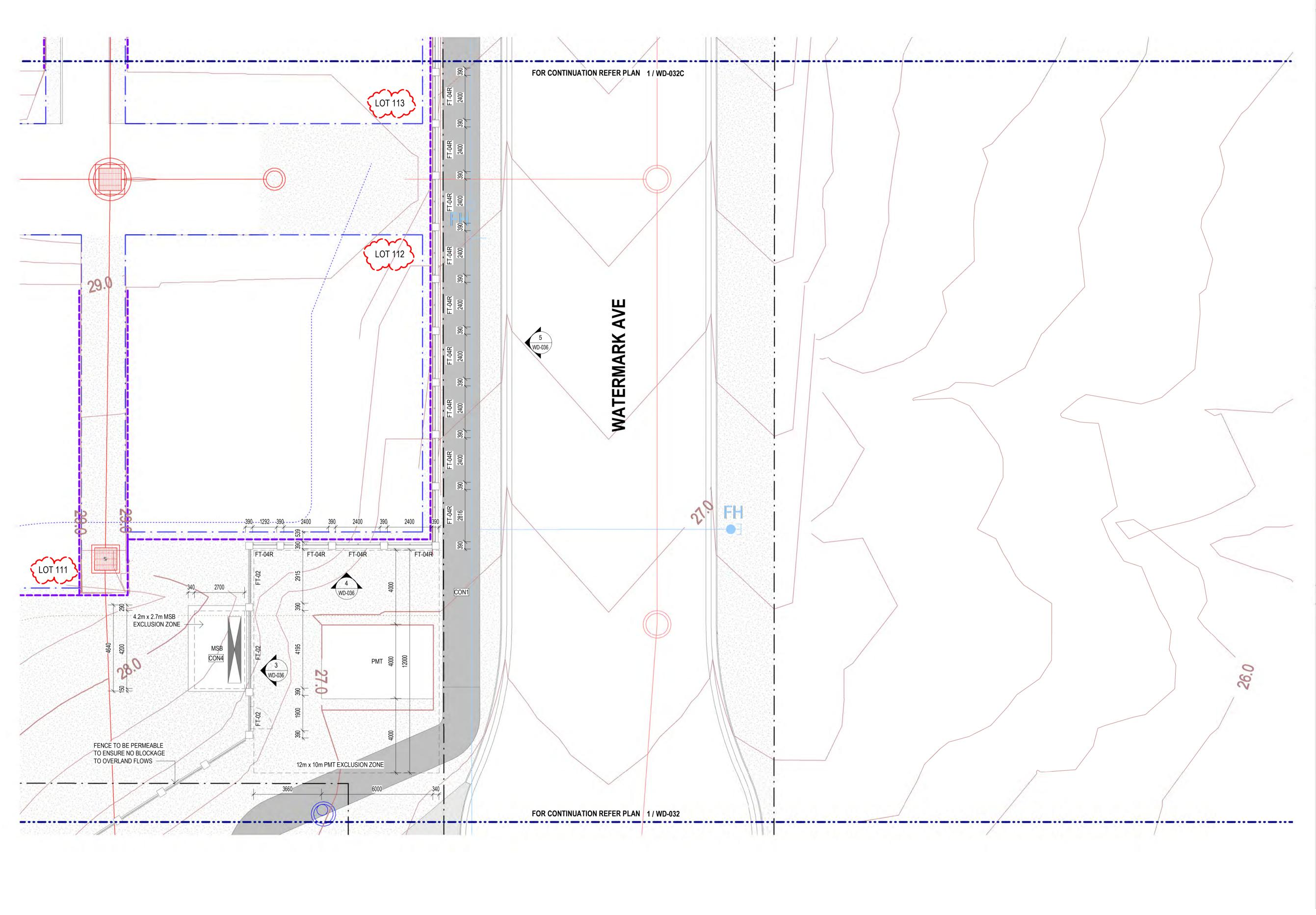
LEGEND

FS	FEATURE STONE VENEER
FB-1	FEATURE BLOCK - TYPE 1
FB-2	FEATURE BLOCK - TYPE 2
CON1	CONCRETE PATH - TYPE 1
CON2	CONCRETE PATH - TYPE 2
CON3	CONCRETE - EXPOSED AGGREGATE
CON4	CONCRETE - STANDARD
	RESIDENTIAL LOT BOUNDARY
	EXTENT OF RETAINING WALL TO CIVIL ENGINEER'S DETAILS
_	STORMWATER (CIVIL)
	STORMWATER (HYDRAULIC)
	OVERLAND FLOW
EL	100mm WIDE CONTINUOUS EDGE LINE PARKING STRIPE

ABBREVIATIONS

BOLBCFT-01FEFT-01RFEFT-02FESLSPTGSITAWLWA	LULSTRADE DILARD NCE TYPE 01 NCE TYPE 01 - RETAIL NCE TYPE 02 OTLIGHT CTILE GROUND SURF ALL LIGHT HEEL STOP		TOR
CALE	DATE	DRAWN BY	
1 : 100@A	1 28.11.23	GG	

JOB No. DRAWING No. REVISION 20200070 WD-032







PROJECT DESCRIPTION SOLANA AGNES WATER

DRAWING

NOTES

CONTRACTOR TO CONFIRM ALL EXISTING SITE LEVELS AND FALLS. ANY DISCREPANCIES ARE TO BE REPORTED TO SITE SUPERINTENDENT IMMEDIATELY.

VERIFY LOCATION OF EXISTING SERVICES BEFORE COMMENCEMENT.

ALL CONSTRUCTION TO BE IN ACCORDANCE WITH THE BUILDING CODE OF AUSTRALIA, BUILDING ACT 1975 AS AMENDED, STANDARD BUILDING BY-LAWS AND RELEVANT AUSTRALIAN STANDARDS.

DIMENSIONS TO BE VERIFIED ON SITE PRIOR TO COMMENCEMENT, PREPARATION OF SHOP DRAWINGS OR MANUFACTURING. FIGURED DIMENSIONS TAKE PRECEDENCE OVER SCALING.

REFER TO CONSULTANTS' DOCUMENTATION FOR EXTENT AND DETAILS OF SERVICES WORKS. DRAWING TO BE READ IN CONJUNCTION WITH STRUCTURAL, ELECTRICAL, HYDRAULIC, MECHANICAL AND SIGNAGE DOCUMENTATION.

MAKE ALLOWANCE FOR ANY ON SITE CORRECTIVE MEASURES TO ACCOUNT FOR SUBSTITUTION.

SOLID HORIZONTAL PORTIONS OF FENCING TO BE LOCATED ALONG RESIDENTIAL ALFRESCO AREAS.

LEGEND

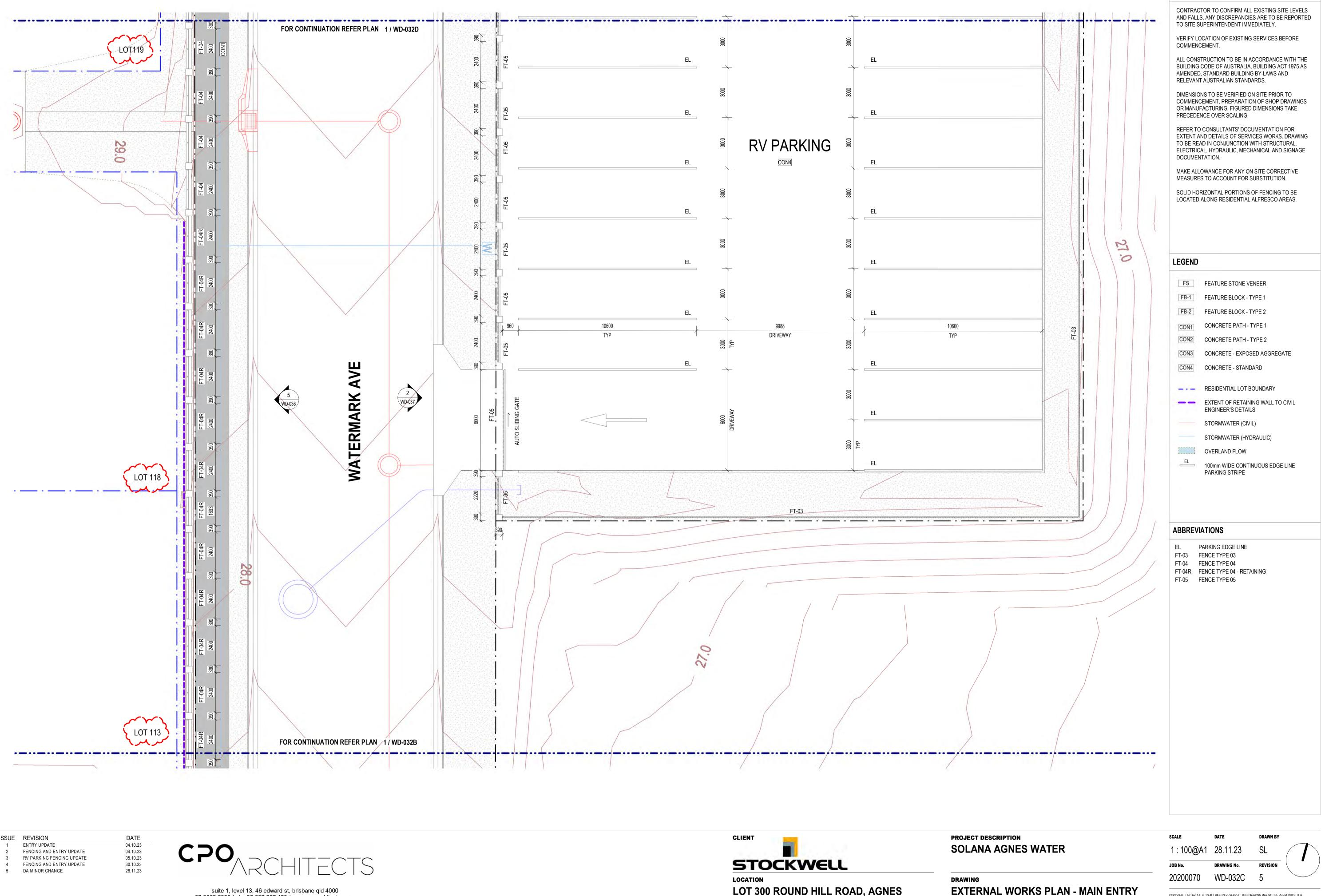
FS	FEATURE STONE VENEER
FB-1	FEATURE BLOCK - TYPE 1
FB-2	FEATURE BLOCK - TYPE 2
CON1	CONCRETE PATH - TYPE 1
CON2	CONCRETE PATH - TYPE 2
CON3	CONCRETE - EXPOSED AGGREGATE
CON4	CONCRETE - STANDARD
	RESIDENTIAL LOT BOUNDARY
	EXTENT OF RETAINING WALL TO CIVIL ENGINEER'S DETAILS
	STORMWATER (CIVIL)
	STORMWATER (HYDRAULIC)
[[]]]]	OVERLAND FLOW
EL	100mm WIDE CONTINUOUS EDGE LINE PARKING STRIPE

ABBREVIATIONS

FT-02	FENCE TYPE 02
FT-04R	FENCE TYPE 04 - RETAINING
MSB	MAIN SWITCHBOARD
PMT	PADMOUNT TRANSFORMER

EXTERNAL WORKS PLAN - MAIN ENTRY

SCALE	DATE	DRAWN BY	
1 : 100@A1	28.11.23	SL	
JOB No.	DRAWING No.	REVISION	
20200070	WD-032B	4	

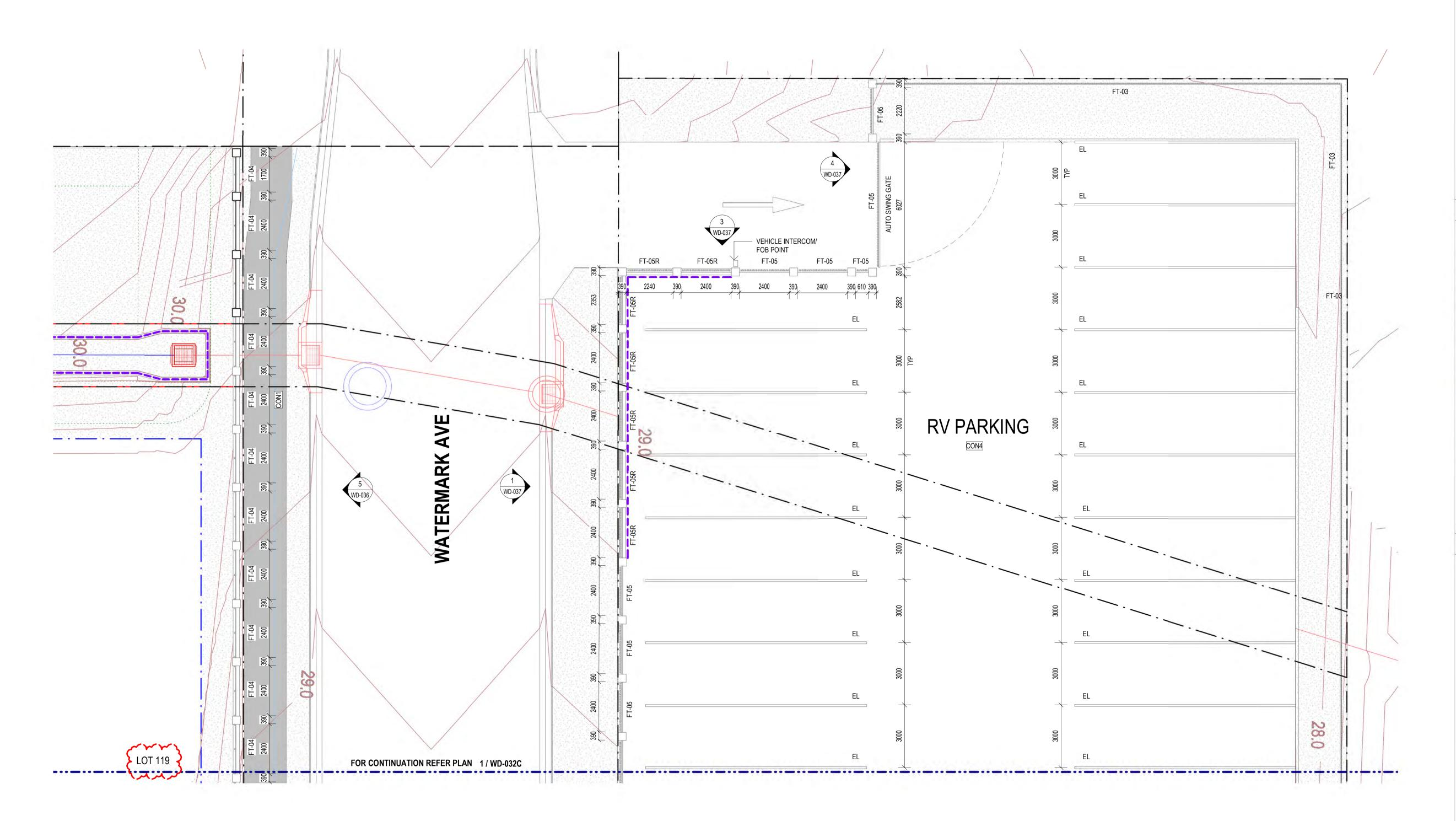


ISSUE	REVISION	DATE	
1	ENTRY UPDATE	04.10.23	~~~~
2	FENCING AND ENTRY UPDATE	04.10.23	
3	RV PARKING FENCING UPDATE	05.10.23	
4	FENCING AND ENTRY UPDATE	30.10.23	
5	DA MINOR CHANGE	28.11.23	



COPYRIGHT CPO ARCHITECTS ALL RIGHTS RESERVED. THIS DRAWING MAY NOT BE REPRODUCED OR TRANSMITTED IN ANY FORM OR BY ANY MEANS IN PART OR IN WHOLE WITHOUT WRITTEN PERMISSION OF CPO ARCHITECTS.

NOTES



ISSUE	REVISION	DATE
1	ENTRY UPDATE	04.10.23
2	FENCING AND ENTRY UPDATE	04.10.23
3	RV PARKING FENCING UPDATE	05.10.23
4	FENCING AND ENTRY UPDATE	30.10.23
5	RV RETAINING WALL UPDATE	31.10.23
6	DA MINOR CHANGE	28.11.23



PROJECT DESCRIPTION SOLANA AGNES WATER

DRAWING

EXTERNAL WORKS PLAN - MAIN ENTRY

NOTES

CONTRACTOR TO CONFIRM ALL EXISTING SITE LEVELS AND FALLS. ANY DISCREPANCIES ARE TO BE REPORTED TO SITE SUPERINTENDENT IMMEDIATELY.

VERIFY LOCATION OF EXISTING SERVICES BEFORE COMMENCEMENT.

ALL CONSTRUCTION TO BE IN ACCORDANCE WITH THE BUILDING CODE OF AUSTRALIA, BUILDING ACT 1975 AS AMENDED, STANDARD BUILDING BY-LAWS AND RELEVANT AUSTRALIAN STANDARDS.

DIMENSIONS TO BE VERIFIED ON SITE PRIOR TO COMMENCEMENT, PREPARATION OF SHOP DRAWINGS OR MANUFACTURING. FIGURED DIMENSIONS TAKE PRECEDENCE OVER SCALING.

REFER TO CONSULTANTS' DOCUMENTATION FOR EXTENT AND DETAILS OF SERVICES WORKS. DRAWING TO BE READ IN CONJUNCTION WITH STRUCTURAL, ELECTRICAL, HYDRAULIC, MECHANICAL AND SIGNAGE DOCUMENTATION.

MAKE ALLOWANCE FOR ANY ON SITE CORRECTIVE MEASURES TO ACCOUNT FOR SUBSTITUTION.

SOLID HORIZONTAL PORTIONS OF FENCING TO BE LOCATED ALONG RESIDENTIAL ALFRESCO AREAS.

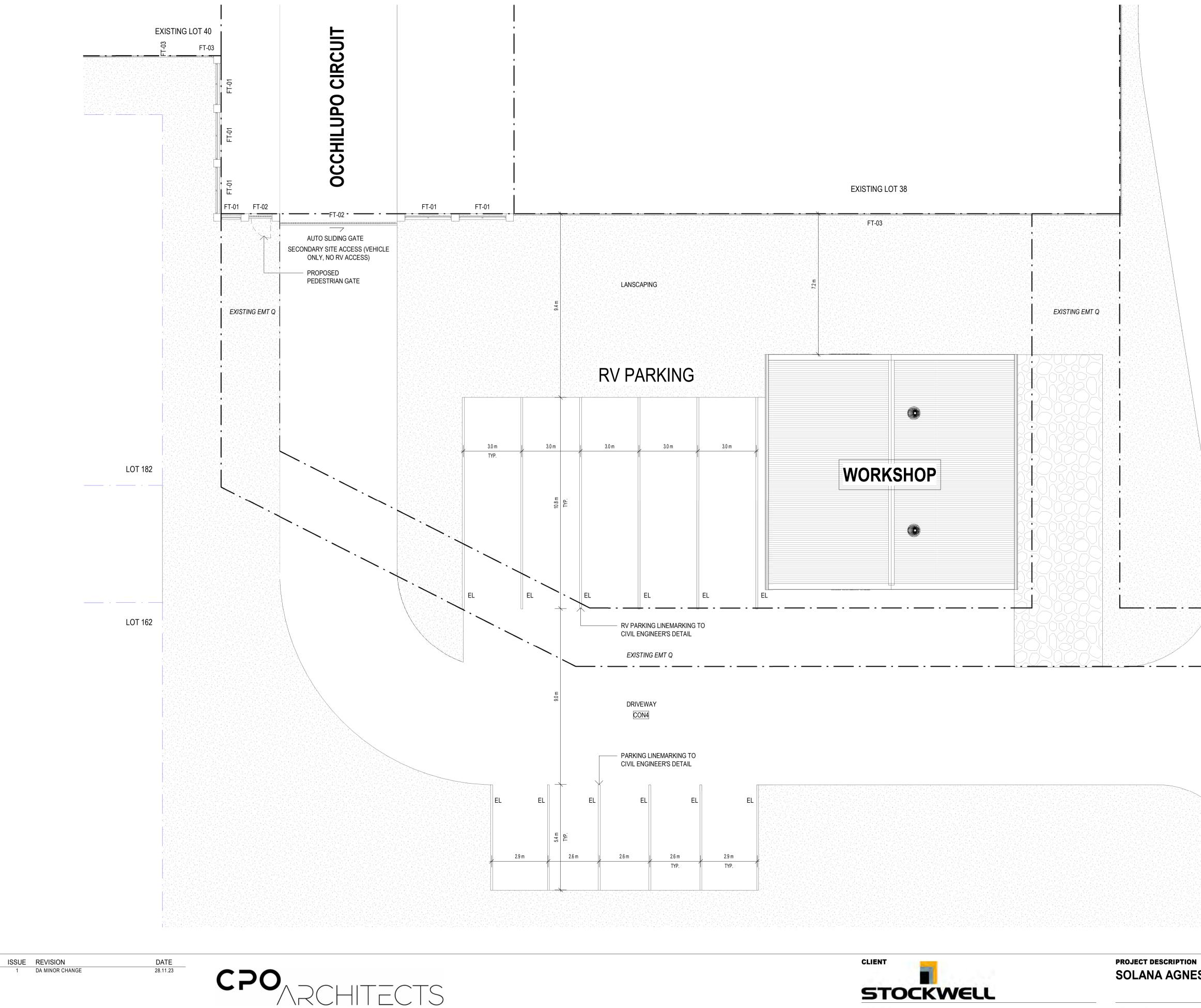
LEGEND

FS	FEATURE STONE VENEER
FB-1	FEATURE BLOCK - TYPE 1
FB-2	FEATURE BLOCK - TYPE 2
CON1	CONCRETE PATH - TYPE 1
CON2	CONCRETE PATH - TYPE 2
CON3	CONCRETE - EXPOSED AGGREGATE
CON4	CONCRETE - STANDARD
	RESIDENTIAL LOT BOUNDARY
	RESIDENTIAL LOT BOUNDARY EXTENT OF RETAINING WALL TO CIVIL ENGINEER'S DETAILS
	EXTENT OF RETAINING WALL TO CIVIL
	EXTENT OF RETAINING WALL TO CIVIL ENGINEER'S DETAILS
	EXTENT OF RETAINING WALL TO CIVIL ENGINEER'S DETAILS STORMWATER (CIVIL)
	EXTENT OF RETAINING WALL TO CIVIL ENGINEER'S DETAILS STORMWATER (CIVIL) STORMWATER (HYDRAULIC)

ABBREVIATIONS

EL	PARKING EDGE LINE
FT-03	FENCE TYPE 03
FT-04	FENCE TYPE 04
FT-05	FENCE TYPE 05
FT-05R	FENCE TYPE 05 - RETAINING

SCALE DATE DRAWN BY 1:100@A1 28.11.23 SL JOB No. DRAWING No. REVISION 20200070 WD-032D





SOLANA AGNES WATER

DRAWING **CIRCUIT ENTRANCE**



CONTRACTOR TO CONFIRM ALL EXISTING SITE LEVELS AND FALLS. ANY DISCREPANCIES ARE TO BE REPORTED TO SITE SUPERINTENDENT IMMEDIATELY.

VERIFY LOCATION OF EXISTING SERVICES BEFORE COMMENCEMENT.

ALL CONSTRUCTION TO BE IN ACCORDANCE WITH THE BUILDING CODE OF AUSTRALIA, BUILDING ACT 1975 AS AMENDED, STANDARD BUILDING BY-LAWS AND RELEVANT AUSTRALIAN STANDARDS.

DIMENSIONS TO BE VERIFIED ON SITE PRIOR TO COMMENCEMENT, PREPARATION OF SHOP DRAWINGS OR MANUFACTURING. FIGURED DIMENSIONS TAKE PRECEDENCE OVER SCALING.

REFER TO CONSULTANTS' DOCUMENTATION FOR EXTENT AND DETAILS OF SERVICES WORKS. DRAWING TO BE READ IN CONJUNCTION WITH STRUCTURAL, ELECTRICAL, HYDRAULIC, MECHANICAL AND SIGNAGE DOCUMENTATION.

MAKE ALLOWANCE FOR ANY ON SITE CORRECTIVE MEASURES TO ACCOUNT FOR SUBSTITUTION.

SOLID HORIZONTAL PORTIONS OF FENCING TO BE LOCATED ALONG RESIDENTIAL ALFRESCO AREAS.

LEGEND

FS	FEATURE STONE VENEER
FB-1	FEATURE BLOCK - TYPE 1
FB-2	FEATURE BLOCK - TYPE 2
CON1	CONCRETE PATH - TYPE 1
CON2	CONCRETE PATH - TYPE 2
CON3	CONCRETE - EXPOSED AGGREGATE
CON4	CONCRETE - STANDARD
	RESIDENTIAL LOT BOUNDARY
	EXTENT OF RETAINING WALL TO CIVIL ENGINEER'S DETAILS
	STORMWATER (CIVIL)
	STORMWATER (HYDRAULIC)
::::::::::::::::::::::::::::::::::::::	OVERLAND FLOW
EL	100mm WIDE CONTINUOUS EDGE LINE PARKING STRIPE

ABBREVIATIONS

EL	PARKING EDGE LINE
FT-01	FENCE TYPE 01
FT-02	FENCE TYPE 02
FT-03	FENCE TYPE 03



EXTERNAL WORKS PLAN - OCCHILUPO

SCALE DATE DRAWN BY 1:100@A1 28.11.23 SL JOB No. DRAWING No. REVISION 20200070 WD-032E