

## **GENERAL MEETING MINUTES**

HELD AT THE COUNCIL CHAMBERS - CIVIC CENTRE 101 GOONDOON STREET, GLADSTONE

On Tuesday 7 February 2023

Commencing at 9.00am

Leisa Dowling
CHIEF EXECUTIVE OFFICER

## **Table of Contents**

ITEM		PAGE
G/0.3.2.	. APOLOGIES AND LEAVE OF ABSENCE	3
G/0.3.3	. MESSAGES OF CONDOLENCE	3
G/0.3.4	. DECLARATION OF INTERESTS	4
G/1. M	AYORAL STATEMENT OF CURRENT ISSUES	5
G/2. CC	ONFIRMATION OF MINUTES	7
G/2.1.	CONFIRMATION OF GENERAL MEETING MINUTES FOR 17 JANUARY 2023	7
G/3. OF	FICERS' REPORTS	8
G/3.1.	2022 YOUTH COUNCIL ANNUAL REPORT AND 2023 YOUTH COUNCIL ENDORS	EMENT8
G/3.2.	COMMUNITY INVESTMENT PROGRAM - IMPACT EVENT APPLICATION	9
G/3.3.	SALE OF LAND	10
G/3.4.	AUDIT RISK AND IMPROVEMENT COMMITTEE MINUTES - 30 NOVEMBER 202	211
G/3.5.	REVIEW OF PROPERTY AND LEASING POLICIES	12
G/3.6.	2023 SMART CITY SUMMIT AND EXPO - TAIWAN	13
G/4. DE	PUTATIONS	14
G/5. CC	DUNCILLORS REPORT	14
G/6. UF	RGENT BUSINESS	15
G/6.1.	TENDER 66-23 DAWSON HIGHWAY AND DRYNAN DRIVE, INTERSECTION SIGN	ALISATION
		15
G/7. NO	OTICE OF MOTION	16
G/8. CC	ONFIDENTIAL ITEMS	16

## **GENERAL MEETING MINUTES 7 FEBRUARY 2023**

## **Elected Members**

Councillor - Mayor M J Burnett

Councillor G G Churchill

Councillor K Goodluck

Councillor R A Hansen

Councillor D V O'Grady

Councillor C A Trevor

Councillor N Muszkat

Councillor C Cameron

Councillor D Branthwaite

## Officers

Mrs L Dowling (Chief Executive Officer)

Mrs R Millett (Executive Secretary)

Mrs T Whalley (Manager Governance and Risk)

Mr M Holmes (General Manager Finance Governance and Risk)

Ms C Quinn (General Manager Strategy and Transformation)

Ms K Lee (General Manager Community Development and Events)

Mr J Tumbers (General Manager Operations)

Mr M Francis (General Manager Strategic Asset Performance)

Mr R Huth (General Manager Customer Experience)

Mr T Mienie (General Manager People Culture and Safety)

Ms J Bolt (Governance Trainee)

Mr M Harris (Media Advisor)

Mr D Dunett (Digital Content Officer)

Ms L Cattermole (Community Investment Officer)

Ms E Costello (Community Development Specialist)

Ms M French (Community Development Officer)

Ms B Janson (Manager Community Partnerships

Mr B Meiring (Manager Tondoon Botanic Gardens)

Ms E Landman (Manager Revenue Services

Ms K Wockner (Manager Contracts and Procurement)

Ms K Patrick (Roads Maintenance Performance Contract Team Leader)

Mr G Scanlan (Economic Development Specialist)

## G/0.3.2. APOLOGIES AND LEAVE OF ABSENCE

Nil

## G/0.3.3. MESSAGES OF CONDOLENCE

Nil

## **G/0.3.4. DECLARATION OF INTERESTS**

## **Mayor Burnett**

Mayor Matthew Burnett declared a conflict of interest in Item G/6.1 Tender 66-23 Dawson Highway and Drynan Drive, Intersection Signalisation as while he was the Labor Party candidate for Flynn in the recent Federal Election, the Labor party made a commitment for funding towards the project. Mayor Burnett advised that as Council is the contractor for the project he has a conflict of interest.

Mayor Burnett left the room during consideration of item G/6.1.

## **G/1. MAYORAL STATEMENT OF CURRENT ISSUES**

I would like to start by acknowledging our Citizen of the Year and Australia Day Award winners. Our Citizen of the Year, Suzanne Thorne; our Young Citizen of the Year, Elle Hetherington; our Sport and Recreation Award winner, John Roeser; Young Peoples Sport and Recreation Award, Olivia Lester; the Arts and Culture Award, Clyde Cameron; the Community Event Award went to the Ubobo Soldiers Settlement Centenary; the Community Volunteer Award, David Noye; and the Mayor's Community Champion, Cheryl Latimer. Congratulations to all those winners and everyone who was nominated, I know there can only be one winner but everyone who was nominated in every one of those categories has just done so much for our community and so much for their area, whether that be sport and recreation or community volunteering, we thank them all for their service to our community and congratulate the winners.

Of course on the same night we welcomed about fifty new Australian citizens to the Gladstone region from twenty one different countries. So fantastic to have, as I said last time, our new citizens being welcomed on the same night as we acknowledged the people that have given back so much to our local community.

We had Australia Day festivities for the first time at East Shores and in Rosedale, Turkey Beach and Builyan and of course right across the region there was events as well. The Bulls, Boots & BBQ's at the Calliope Rodeo on the Saturday and just a bunch of activities for Australia Day right across the region, Agnes Water had a fun day there as well. Thank you to Kylie and her team again for putting on our Australia Day events across the region. East Shores was very popular and I'm sure in two years time it will be back there again, but next year the regional event will be back in Millennium Esplanade.

History was created in Gladstone on Saturday with the NRL Dolphins running on the field for the very first time against our Central Queensland Capras. I think anyone who was there will agree it was not just a fantastic day of footy but a fantastic weekend of footy as well with the coaching clinics and the all abilities clinic and the sportsman lunch and everything else that went with it. It was certainly good to see the Dolphins run on for their very first game at Marley Brown. As I said to the Dolphins CEO on Sunday, the best part was watching the kids run out on the field at half time and full time, although they did struggle to get them off the field after a while. The kids from the Gladstone region and visitors really had a fantastic time, and I think if the NRL would allow them to run on the field they might be able to burn off some energy during the half time breaks we might get a lot more kids back to the footy because it was just a fantastic day.

Events coming up in the Gladstone region of course the Agnes Blues, Roots & Rock Festival on Friday 17 February to Sunday 19 February, you better get in and get tickets for that quickly. The Community Musical, Grease on 23 February, it starts then and then of course goes over a couple of weekends. The Tannum Crab Classic is coming up on Sunday 2 April as well, just a few events to keep you entertained over the next few weeks.

This morning we have some special guests in our Gallery with us, it gives me great pleasure to recognise Brent Braddick and his career, a career which has spanned five decades, an incredible 38 years with the Gladstone Regional Council and Gladstone City Council. Brent joins us today alongside his wife Raylene, thank you for joining us this morning. Brent commenced his career in January 1985 and worked in several roles including the Ganger at the Tondoon Botanic Gardens, the Horticultural Foreman for the city, Technical Officer for Parks before stepping into the newly created Curator of the Tondoon Botanic Gardens in 2005 - a role he has held for the past eighteen years. Brent's knowledge and experience was integral in the development of the Tondoon Botanic Gardens, no one can dispute that, for the past thirty four years, and he has lived on-site with his family.

On behalf of Gladstone Regional Council, I would like to thank you for your commitment and dedication in the fundamental role you have played, and is not limited to, but let me mention a few.

## **GENERAL MEETING MINUTES 7 FEBRUARY 2023**

For the Gladstone City: the planning and development of many parks and median strips; the planting of thousands of trees; the planning of kilometres of irrigation around the city and around the region.

For the Tondoon Botanic Gardens: your involvement in the development of the Tondoon collection database, which is still to date the only database from a Botanic Garden in Queensland that can digitally 'talk' to the Queensland Herbarium. Surveying the location of nearly all the plants in Tondoon, linked with accurate origin documentation, nursery records and planting records for virtually all the plants in the Gardens, which can now be searched and viewed on a digital interactive map in the field, this is a highly significant achievement. In Australia, only the National Botanic Gardens in Canberra and the Royal Botanic Garden in Sydney have similar systems, not bad for regional Queensland. The development of course of the Norm Gibson Herbarium, which now contains around four thousand species collected from plants growing in this region. Discovering four new plant species; and working alongside many volunteers and educating our region on all thing's flora.

Brent, we wish you health and happiness and the best in your retirement and thank you for your contribution to our community for the past 38 years. Our Botanic Gardens are what they are today because the work you have put into them, so thank you very much.

## **G/2. CONFIRMATION OF MINUTES**

## G/2.1. CONFIRMATION OF GENERAL MEETING MINUTES FOR 17 JANUARY 2023

Responsible Officer: Chief Executive Officer

Council Meeting Date: 7 February 2023

File Ref: CM7.2

## **Purpose:**

Confirmation of the minutes of the General Meeting held on 17 January 2023.

## Officer's Recommendation:

That the minutes of the General Meeting of Council held on 17 January 2023 be confirmed.

## **GM/23/4917 Council Resolution:**

Moved Cr Churchill Seconded Cr Trevor

That the Officer's Recommendation be adopted.

## G/3. OFFICERS' REPORTS

# G/3.1. 2022 YOUTH COUNCIL ANNUAL REPORT AND 2023 YOUTH COUNCIL ENDORSEMENT

Responsible Officer: General Manager Community Development and Events

Council Meeting Date: 7 February 2023

File Ref: CC9.10

## **Purpose:**

The purpose of this report is to give an overview of the work and achievements of the Gladstone Region Youth Council Advisory Committee in 2022 and to consider proposed appointments for endorsement to the Gladstone Region Youth Council Advisory Committee for 2023.

## Officer's Recommendation:

## That Council:

- 1. Receive the 2022 Gladstone Region Youth Council Advisory Committee Annual Report and the 2022 Youth Summit Key Reflections Report; and
- 2. Appoint the following 11 nominees to the Gladstone Region Youth Council Advisory Committee for a term of 1 year expiring on 31 December 2023:
  - Rommiel Malig
  - Emma Roulston
  - Chloe Sydes
  - Jessica Toms
  - Tayla Bullen
  - Jie Xi Zang
- Rachel Smith
- Jakob Humphries
- Alahni Rozycki
- Georgia Mossman
- Daniel Trainer

## GM/23/4918 Council Resolution:

Moved Cr Hansen Seconded Cr O'Grady

That the Officer's Recommendation be adopted.

## G/3.2. COMMUNITY INVESTMENT PROGRAM - IMPACT EVENT APPLICATION

Responsible Officer: General Manager Community Development and Events

Council Meeting Date: 7 February 2023

File Ref: GS 3.1

## **Purpose:**

To consider the recommendation of the Community Investment Panel on an application received under the Impact Fund.

## Officer's Recommendation:

## That Council:

1. Adopt the Community Investment Panel recommendation of funding for the applications received under the categories of funding tabled below:

Application ID	Applicant	Project	Recommended Amount
IMPACT001	Rainbow on the Reef Ltd	Rainbow on the Reef Festival and Fair Day	\$21,250
		Total Funding Requested	\$21,250

and

2. Authorise the Chief Executive Officer or delegate to finalise and execute funding agreements with the successful applicants detailing relevant entitlements and conditions.

## **GM/23/4919 Council Resolution:**

Moved Cr Muszkat Seconded Cr Churchill

That the Officer's Recommendation be adopted.

## **GENERAL MEETING MINUTES 7 FEBRUARY 2023**

## G/3.3. SALE OF LAND

Responsible Officer: General Manager Finance Governance and Risk

Council Meeting Date: 7 February 2023

File Ref: RV7.1

## **Purpose:**

This report identifies properties that have outstanding rates in excess of three years and recovery action is available under the Local Government Regulation 2012.

## Officer's Recommendation:

That Council, pursuant to section 140(2) of *Local Government Regulation 2012*, resolve to sell the 41 properties listed in Attachment 1 to the officer's report, for overdue rates and charges

## **GM/23/4920 Council Resolution:**

Moved Cr Hansen Seconded Cr Branthwaite

That the Officer's Recommendation be adopted.

## G/3.4. AUDIT RISK AND IMPROVEMENT COMMITTEE MINUTES - 30 NOVEMBER 2022

**Responsible Officer:** General Manager Finance Governance and Risk

Council Meeting Date: 7 February 2023

File Ref: CM26.2

## **Purpose:**

To present a report about the matters presented at the Audit Risk and Improvement Committee meeting held 30 November 2022, pursuant to section 211 of the *Local Government Regulation 2012*.

## Officer's Recommendation:

The Council receive the minutes of the Audit Risk and Improvement Committee Meeting that was held on 30 November 2022.

## **GM/23/4921 Council Resolution:**

Moved Cr Goodluck Seconded Cr O'Grady

That the Officer's Recommendation be adopted.

## G/3.5. REVIEW OF PROPERTY AND LEASING POLICIES

**Responsible Officer:** General Manager Finance Governance and Risk

Council Meeting Date: 7 February 2023

File Ref: CM28.2

## **Purpose:**

To consider changes proposed following review of the Corporate Property Policy and Leasing of Land for Sport and Recreation Purposes Policy.

## Officer's Recommendation:

## That Council:

- 1. Repeal existing P-2016-23 Corporate Property Policy;
- 2. Repeal existing P-2017-35 Leasing of Land for Sport and Recreation Purposes Policy; and
- 3. Adopt P-2023-02 Land Transaction Policy provided as Addendum 1.

## GM/23/4922 Council Resolution:

Moved Cr Churchill Seconded Cr Goodluck

That the Officer's Recommendation be adopted.

## G/3.6. 2023 SMART CITY SUMMIT AND EXPO - TAIWAN

**Responsible Officer:** Chief Executive Officer

**Council Meeting Date:** 7 February 2023

File Ref: CM7.2

## **Purpose:**

To update Council on an invitation from Taipei Computer Association (TCA) and Taipei City Government to the Mayor to lead a Gladstone VIP delegation to present and participate at the 2023 Smart City Summit and Expo (SCSE) being held in Taipei Taiwan 28 to 31 March 2023 and hosted by National Development Council.

## Officer's Recommendation:

## That Council:

 Authorise Mayor Matt Burnett and Economic Development Specialist to lead a delegation to present and participate at the 2023 Smart City Summit and Expo in Taiwan at the Taipei Nangang Exhibition Center from 28 to 31 March 2023.

## **GM/23/4923 Council Resolution:**

Moved Cr O'Grady Seconded Cr Goodluck

That the Officer's Recommendation be adopted.

## **G/4. DEPUTATIONS**

Nil

## **G/5. COUNCILLORS REPORT**

## GM/23/4924 Procedural Motion:

Moved Councillor Branthwaite

That the Gladstone Healthy Harbour Partnership Stewardship Report 2022 be tabled.

Councillor Darryl Branthwaite noted that the Stewardship Report is a collection of local stewardship activities, demonstrating what has been achieved, over the past years, to contribute to the continuing good health of the Gladstone Harbour.

Cr Branthwaite advised that the Stewardship Report 2022 includes reports from the Gladstone Healthy Harbour Partnership chair; the Gidarjil Development Corporation Ltd; and the office of the Great Barrier Reef and World Heritage. Cr Branthwaite further noted that the report includes updates from Council on the facilitation of the Litter Education and Awareness Program (LEAP) which worked with local schools to take the next leap to prevent storm water pollution and additional reports from Council on waterway plant restoration and smarter road designs to stop the runoff to benefit the reef. The Stewardship Report 2022 includes the Gladstone Ports Corporations success on the living seawalls and seagrass monitoring partnership which researched its 20-year milestone; Queensland Alumina Limited provides their five-year QAL environmental strategy wrap up; the Fitzroy Basin Association and CQ University report on the fisheries habitat restoration program being conducted at the Gladstone Harbour to restore seagrass meadows and ecosystems; Australia Pacific LNG and CQ University provide a report on teaching the next generation to protect the harbour with environmental education; Shell QGC advise the achievement of staff volunteers to help restore seagrass meadows; Gladstone Power Station (NRG) discuss responsibly managing ash waste; and Boyne Smelters Limited and Rio Tinto report on funding initiatives with long-lasting impact.

Cr Branthwaite encouraged everyone to read the report which is available in various areas around the region and online.

Cr Branthwaite further noted the Harbour Health Report Card is due this month and to look out for the launch throughout the region.

The meeting was adjourned for morning tea at 9:57am and reconvened at 10:33am.

## **G/6. URGENT BUSINESS**

# G/6.1. TENDER 66-23 DAWSON HIGHWAY AND DRYNAN DRIVE, INTERSECTION SIGNALISATION

Responsible Officer: General Manager Finance Governance and Risk

Council Meeting Date: 7 February 2023

File Ref: PE1.1

# Mayor Burnett (declarable conflict of interest) left the room for Agenda Item G/6.1. and did not participate in the decision.

(refer G/0.3.1. Disclosure of Interest section of the minutes - page 4)

## **GM/23/4925** Procedural Motion:

Moved: Cr Hanson Seconded: Cr Cameron

That in accordance with the Local Government Regulation 2012, section 254J, Council close the meeting to discuss Item G/6.1 Tender 66-23 Dawson Highway and Drynan Drive, Intersection Signalisation.

Item G/6.1 Tender 66-23 Dawson Highway and Drynan Drive, Intersection Signalisation will be closed under section 254J (g) negotiations relating to a commercial matter involved the local government for which a public discussion would be likely to prejudice the interest of the local government as this item will discuss contract negotiations.

**CARRIED** 

The item was discussed and considered including the presentation of different options to consider and the opportunities and risks associated with the item.

## GM/23/4926 Procedural Motion:

Moved: Cr Churchill Seconded: Cr Banthwaite

That Council reopen the meeting to the public.

**CARRIED** 

## **GM/23/4927 Council Resolution:**

Moved Cr O'Grady Seconded Cr Branthwaite

That Council endorse the Tender Evaluation Panel's recommendation to accept the offer from Durack Civil Pty Ltd and delegate authority to the Chief Executive Officer to enter into a contract with Durack Civil Pty Ltd for Tender 66-23 Dawson Highway and Drynan Drive Signalisation subject to:

- 1. The finalisation of contract negotiations with Durack Civil Pty Ltd to the satisfaction of the Chief Executive Officer; and
- 2. Council receiving sufficient funding approval from the Department of Transport and Main Roads to complete the contract.

## **G/7. NOTICE OF MOTION**

Nil

## **G/8. CONFIDENTIAL ITEMS**

Nil

There being no further business the Mayor formally closed the meeting.

THE MEETING CLOSED AT 10.52am

# ATTACHMENTS Addendum 1



Title	LAND TRANSACTION POLICY
Policy Number	P-2023-02
Business Unit/s	STRATEGIC ASSET PERFORMANCE
Date of Adoption	
Resolution Number	
Review Date	
Date Repealed	

## 1.0 PURPOSE:

This policy outlines how Gladstone Regional Council (Council) will manage its land transactions in accordance with legislative requirements to support consistent and sustainable asset management.

## 2.0 SCOPE:

This policy applies to:

- all acquisition of land by Council;
- disposal of Council-owned land or Council's interest in land;
- lease of land under the control of Council; and
- leasing of land by Council from third parties.

## This policy excludes:

- disposal of assets other than land;
- sale of land or property pertaining to rate arrears;
- approved commercial activities on Council land;
- · easements over private property and road reserves; and
- venue hire.

## 3.0 RELATED LEGISLATION:

- Acquisition of Land Act 1967;
- Associations Incorporation Act 1981;
- Corporations Act 2001 (Commonwealth);
- Corporations (Aboriginal and Torres Strait Islander) Act 2006 (Commonwealth);
- Environmental Protection Act 1994;
- Human Rights Act 2019
- Land Act 1994;
- Land Title Act 1994;
- Land Protection (Pest & Stock Route Management) Act 2002;
- Land Valuation Act 2010;
- Local Government Act 2009;



GLADSTONE REGIONAL COUNCIL
POLICY NO. P-2023-02 – LAND TRANSACTION POLICY
PAGE 2 of 7



- Local Government Regulation 2012;
- Local Law No. 1 (Administration) 2011;
- Subordinate Local Law No. 1.2 (Commercial Use of Local Government Controlled Areas and Roads) 2011;
- Local Law No. 4 (Local Government Controlled Areas, Facilities and Roads) 2011;
- Subordinate Local Law No. 4 (Local Government Controlled Areas, Facilities and Roads) 2011;
- Neighbourhood Disputes (Dividing Fences and Trees) Act 2011;
- Planning Act 2016;
- Residential Tenancies and Rooming Accommodation Act 2008;
- Valuation of Land Regulation 2003;
- Valuers Registration Act 1992;
- Valuers Registration Regulation 2003;
- Work Health and Safety Act 2011.

## 4.0 RELATED DOCUMENTS:

- · Asset Disposal Corporate Standard
- Asset Management Policy;
- Council Standard Freehold Lease Sporting Fields Template;
- Council Standard Trustee Lease Sporting Fields Template;
- Department of Natural Resources and Mines Guidelines for Local Governments compulsory acquisition of land
- · Department of Natural Resources and Mines Prescribed Terms Framework;
- Financial Non-Current Asset Accounting Policy;
- · Indigenous Land Use Agreements (ILUA);
- · Investment Decision Framework Policy;
- Procurement Policy;
- · Procurement Corporate Standard.

## 5.0 DEFINITIONS:

To assist in the interpretation of this policy the following definitions apply:

"Asset" means an item that provides value to Council.

"Acquisition" means land or interest in land which are purchased or obtained.

"Community Organisation" means an entity that carries on activities for a public purpose or another entity whose primary object is not directed at making a profit and:

- it does not distribute its income and property among members; and
- it does not pay dividends to members.

"Disposal" means the sale or otherwise removal of land owned or the interest held in land.

"Land" includes land under the control of Council either as a trustee or as a registered owner in fee simple.

GLADSTONE REGIONAL COUNCIL
POLICY NO. P-2023-02 – LAND TRANSACTION POLICY
PAGE 3 of 7

"Lease" means an interest in land or buildings that gives exclusive possession and is given by a landowner (lessor) to another person (lessee) for a fixed duration.

"Incorporated" means incorporated by law under the Associations Incorporation Act 1981, or the Corporations Act 2001 (Commonwealth), or the Aboriginal Councils and Associations Act 1976 (Commonwealth).

"Market Value" means the estimated amount, as determined by a Qualified Valuer, for which a property should exchange on the date of valuation in accordance with the International Valuation Standards Council definition of Market Value. It is assumed the amount excludes GST unless otherwise specified.

"Outstanding Matter" means unpaid rates or charges, outstanding invoices, grant funds received from Council that have not been adequately acquitted, or breach of any conditions of any other agreements with Council including previous lease agreements.

"Qualified Valuer" means a qualified valuer who is registered in accordance with the Valuers Registration Act 1992 and the Valuers Registration Regulation 2013.

"Secondary Use" means the ability to utilise an underperforming real property beyond its primary function where secondary application does not prohibit or unduly interfere with the primary use function.

"Transaction" means the acquisition or disposal of land.

## 6.0 POLICY STATEMENT:

## 6.1 Principles

Council will manage its land assets smartly, effectively, and efficiently by:

- being consistent and transparent in land transactions;
- · being a responsible land manager guided by Council's strategic and operational needs;
- enhancing and protecting the environment and native title;
- improving social amenity and establishing community facilities having regard to Council's investment decision framework;
- · identifying opportunities for secondary use of land;
- encouraging resilient and strengthened community organisations;
- pursuing whole of life costings including optimising returns on investments; and
- where appropriate, complement, not compete, with the private market.

## 6.2 Acquisitions

Council may acquire land for a variety of purposes including statutory, public, investment, or development and will seek to obtain the highest form of land tenure. Land may be acquired in three ways:

- 1. mutual agreement;
- 2. resumption agreement under the Acquisition of Land Act 1967; or
- 3. resumption under the Acquisition of Land Act 1967.

GLADSTONE REGIONAL COUNCIL
POLICY NO. P-2023-02 – LAND TRANSACTION POLICY
PAGE 4 of 7



Where land has been identified for acquisition, Council will negotiate a fair and reasonable price with the property owner. In circumstances where the land is of strategic importance or is significant for the local community and mutual agreement cannot be reached, Council will pursue resumption under the *Acquisition of Land Act 1967*.

## 6.3 Disposal

Council has no obligation to make land available. Where land becomes available, Council may dispose of the land via sale, lease, licence, or permit to occupy.

Depending on the circumstances (i.e. nature of the land, community need, legal access restrictions, etc), the land will be offered via:

- written tender or auction;
- expression of interest to community organisations recorded in a register of interest;
- by invitation to an individual or community organisation; or
- the circumstances set out under section 236 of the Local Government Regulation 2012.

## 6.3.1 Expressions of Interest

Individuals or groups seeking to lease or purchase land from Council may register their interest by submitting an expression of interest application. All applications will be recorded in a register; however, such applications do not provide exclusivity to land.

## 6.3.2 Leasing to Third Parties

For the purposes of this section, references to leasing will include licences and permits to occupy.

Where possible, Council will register all leases. In circumstances where a lessee has initiated the lease, Council may seek to recover all reasonable expenses incurred by Council in the registration of the lease (i.e. survey plan costs). This may be recovered through an annual rental payment or invoice upon demand.

## 6.3.2.1 Lease Term

Council will offer a maximum lease term of up to ten (10) years determined on a case-bycase basis and considering:

- the proposed lessee's history;
- the proposed lessee's financial viability (i.e. ability to generate sufficient income, meet debt commitments, etc);
- · current investment on the land (if applicable); and
- potential/future investment on the land.

By exception, Council may consider a lease term of up to thirty (30) years having regard to:

· the considerations identified above;

GLADSTONE REGIONAL COUNCIL POLICY NO. P-2023-02 – LAND TRANSACTION POLICY PAGE 5 of 7



- capital investment on the land; and
- the requirements of the Planning Act 2016.

## 6.3.2.2 Lease Conditions

All leases will clearly define ownership and control of assets, including (at a minimum):

- · maintenance responsibilities;
- insurance responsibilities;
- · costs borne by the lessee (i.e. outgoings);
- ownership of fixed improvements during lease term and at the expiry or termination of the lease;
- special terms (i.e. additions to premises, third party use of premises, etc).

## 6.3.2.3 Leasing for Community Purposes

Council supports community organisations by way of the provision of land to a wide range of community organisations through leasing arrangements. Land available to community organisations is a limited resource and one which must be managed diligently to ensure the best outcome for the community.

To be eligible for a community lease, the organisation must:

- be incorporated;
- be a community organisation;
- be based and have a membership base within the Gladstone Regional Council local government area;
- not have any outstanding matters before Council;
- offer membership to any member of the public without imposing conditions which Council considers unreasonable; and
- satisfy Council that it is a reputable organisation and has the funds or is capable of obtaining sufficient funds to manage and maintain the leased property to an acceptable standard.

## 6.3.2.4 Leasing to Government Agencies

Council recognises the integral role it plays in helping the community to access services and prepare and respond to an emergency situation. A lease may be granted to a government agency to allow a service to be provided or to help the agency to prepare for or deal with an emergency situation within the region.

## 6.3.2.5 Leasing for Commercial and Other Purposes

Leases may be granted for a commercial purpose. All leases of a commercial nature will be offered to the market in accordance with the requirements of the *Local Government Act* 2009 and the *Local Government Regulation 2012*.

Returns on residential, commercial, or industrial land must achieve a minimum of the current market price.

GLADSTONE REGIONAL COUNCIL POLICY NO. P-2023-02 – LAND TRANSACTION POLICY PAGE 6 of 7



All costs associated with commercial leases will be the responsibility of the lessee.

## 6.3.2.6 Sale of Land

All land sales will be transparent, equitable, and should achieve market value. The method of disposal will be in accordance with the *Local Government Regulation 2012*.

## 6.4 Leasing from Third Parties

Council may be required to lease land from a third party for an identified operational or strategic need.

Prior to entering a lease agreement, as a minimum, Council will:

- inspect the land to assess:
  - o appropriateness;
  - o ability to meet the required purpose; and
  - risk;
- review market trends and conditions, including obtaining a market valuation;
- undertake whole of life costings;
- · review lease conditions; and
- · consider alternative options available.

## 7.0 ATTACHMENTS:

Nil.

## 8.0 REVIEW MECHANISM:

This policy will be reviewed when any of the following occur:

- 1. The related legislation or governing documents are amended or replaced; or
- 2. Other circumstances as determined by resolution of Council or the CEO; or
- 3. Five (5) years from date of adoption.





GLADSTONE REGIONAL COUNCIL
POLICY NO. P-2023-02 – LAND TRANSACTION POLICY
PAGE 7 of 7

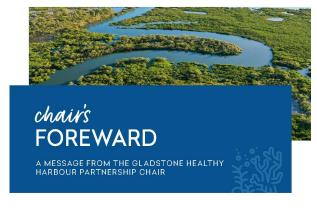
Date	Council Resolution No.	Notes (including the prior Policy No, precise o	
		change/s, etc)	
19 November 2013	G/13/1795		
16 June 2016	G/16/2823	Resolution Number CSC/16/0029 – Commercial Services Committee.	
		Consolidation of P-2016-23 Corporate Property Policy and P-2017-35 Leasing of Land for Sport and Recreation Purposes Policy into a single policy. Other amendments to name, lease term consolidation of sections/content, removed Review of Property Portfolio, Easements, Funding Strategy sections, etc.	
	19 November 2013	Resolution No.           19 November 2013         G/13/1795	

LEISA DOWLING
CHIEF EXECUTIVE OFFICER

## Addendum 2







The Gladstone Healthy Harbour Partnership was formed in 2013 with the purpose of developing a report card and improving monitoring and understanding of the harbour. The fact that it was initially formed and has produced annual reports since then is evidence of the importance of the harbour to the community and different stakeholders.

The Report Card focuses on monitoring the health of the harbour, it does not capture the various actions that the community, industry, government and other stakeholders themselves invest into maintaining its health.

The Stewardship Report fills this gap, and complements the report card by showing the level of commitment of the Gladstone community to protecting their core asset. The outcomes support each other, with the Report Card communicating the condition of the horbour each year, and the Stewardship Report the extent and diversity of organised and voluntary actions taken to improve its condition. Just as healthy ecosystems are supported by a web of ecosystem services, maintaining a leadthy environment requires a network of management actions and guidelines supported by an active and engaged community.

This Stewardship Report gives insights into the strength of this for the Gladstone Harbour.

Prof. Iain Gordon

2 | 2022 STEWARDSHIP REPORT



AS A PARTNERSHIP, GHHP INCORPORATES GOVERNMENT, INDUSTRY, RESEARCH GROUPS AND COMMUNITY WITH THE SHARED GOALS OF;





# supporting TRADITIONAL OWNER-LED MONITORING ON **SEA COUNTRY**

OFFICE OF THE GREAT BARRIER REEF & WORLD HERITAGE & GIDARJIL DEVELOPMENT CORPORATION



The challenges facing the Great Barrier Reef are huge and demand the collective effort of government, industry, community, Landcare and Natural Resource Management groups and Traditional Owners: Traditional Owners in particular have a special and enduring connection to Great Barrier Reef Sea Country that includes a connection with the Reef's evolution into what it is today.

The Australian and Queensland governments' Reef 2050 Long-Term Sustainability Plan (Reef 2059 Plan) includes broad objectives to increase the role of Traditional Owners in developing and implementing management responses and having a greater say in management decision-mediajn in elation to the Reef. This includes an objective to 'increase Traditional Owner-lad co-designed and co-delivered water quality projects and programs'.

Established in 2000, Gladrill Development Corporation Ltd (Gladrill) oversees the Port Curtis Corol Coast Traditional Use Marine Resources Agreement (PCCC TURA), which addresses native title claims and aspirations for Sea Country management by the Gooreng Gooreng, Gurang, Byellee and Tairbeilang people. (Gladrill has been part of the Queensland Government's Land and Sea Ranger Program since 2009 and through this, has been involved in a range of marine surveys monitoring seagrass, coral, water quality and marine fauna.

Since 2020, the Queensland Government's Queensland Reaf Water Quality Program has funded Gladifil to carry out inshore coral and water quality monitoring in the southern Great Barrier Reaf. This project builds upon work carried out for the Great Barrier Reaf Foundation almost at increasing Traditional Owner-lead oc-designed and co-delivered water quality projects, increasing the skills and capacity of Traditional Owners to manage their sea Country, and filing eReafs model! data gaps for the southern Great Barrier Reaf.

Another focus has been to train Gidarijii Land and Sea Rangers in monitoring methods used as part of the Great Barrier Reef Marine Park Authority's Marine Monitoring Program and the Austrolian Institute of Marine Science's Long-Term Monitoring Program, with the data collected supporting Reefs and ultimately, the Reef Water Quality Report Card.

To date, the Gidarjil monitoring project has undertaken ten water quality and three coord surveys covering a total offitteen monitoring sites. Several of the sites are located in the Radd's Bay region of Gladstone Har

The Butchulla people granted permission for Gladriji to access these sites and Butchulla Land and Sea Rangers have worked together with their Gladriji counterparts to carry out sampling at those locations. This has provided the Butchulla Land and Sea Rangers with additional skills and experience and fostered a closer working relationship betwee the Gidarjil PCCC and Butchulla Traditional Owne

According to Saranne Giudice, the Gidarjii project manager, "PCCC and Butchulla Elders share a strong and enduring connection to sea country. Cord reefs in PCCC and Butchulla sea country are part of a of a spiritual seascape where connection is vitally important. Cord spawning events are recognised in seasonal calendars and the stories of the Elders." This project allows PCCC and Butchulla tradition owners to continue that connection through working an outlier.

on country.

According to Des Purcell, a Taribelang Bunda
Traditional Owner and skipper of Gidarjil's research
vessels, "Being involved in this project has not only
enabled Traditional Owners to spend time on their
sea country and visit these areas, it has a los allowed
hem to play a part in the collection of research data
to address a scientific knowledge aga while also
incorporating Traditional Ecological Knowledge. As
Traditional Owners, it gives us tremendous pride that
we are fulfilling our cultural responsibilities to look
after land and sea country, as well as educating the
wider Australian community about the importance of
good water qualify and caring for and maintaining
these special sites".





2022 STEWARDSHIP REPORT | 5

## local schools TAKE THE NEXT LEAP TO PREVENT STORMWATER **POLLUTION** GLADSTONE REGIONAL COUNCIL

From May 2021 to June 2022, Gladstone Regional Council facilitated the Litter Education and Awareness Program (LEAP) to give local students the opportunity to learn about stormwater pollution, environmental conservation, and litter source reduction.

Run in collaboration with 10 local Reef Guardian run in collaboration with 10 local likeer Gudration Schools, Clearmater Group and Tangaroa Blue, the program involved installing litter capture devices around participating schools, analysing the contents captured over the 12-month period and educating students about stormwater pollution and ways to

Gladstone Region Councillor and GHHP Management Committee Member Darryl Branthwaite says the program allowed students a unique opportunity to learn about litter management first-hand.

WE INSTALLED DRAIN BUDDIES AT ALL OF THE PARTICIPATING SCHOOLS, WHICH IS A HEAVY-**DUTY MESH BASKET THAT** CAPTURES ANY LITTER OR DEBRIS THAT WOULD NORMALLY WASH DOWN THE DRAIN," EXPLAINS CR BRANTHWAITE.

They essentially strain the pollutants and debris from the stormwater and allowed the students to physically see what was entering the drains around their school and learn about the impact this has on our waterways."

In Term 4 of 2021 and Term 2 of 2022, litter sorting and educational events were held at each participating school to give the students a chance to see the captured litter, discuss why it come to be there and ways they can help address the issue.

The following schools participated in the program:

Toolooa State High School

Chanel College

Kin Kora State School

- Kin Kora State School
   Clinton State School
   Gladestone State High School
   Gladestone State High School
   Stubhis Catholic Primary School
   Stubhis Catholic Primary School
   Boyne Island State School
   Tannum Sands State School
   Agnes Water State School

#### WHAT'S REALLY ENTERING OUR WATERWAYS

A total of 12,315 pieces of litter were captured during the 12-month program before being hand-counted and categorised by school students into the various litter categories.



TOP: Students from Boyne Island State School take part in the LEAP program. BOTTOM: Litter Collection results data collected over the program's 12 month period.

The resultant data will be uploaded to the Australian Marine Debris Database and made available to researchers and litter reduction organisations to support ongoing litter monitoring and reduction campaigns.

'Film remnants" were found to be the most common type of litter found with 2634 individual pieces counted. This was followed by confetti/glitter, confectionary wrappers, foil and plastic straw

6 | 2022 STEWARDSHIP REPORT

2022 STEWARDSHIP REPORT | 7

## waterway PLANT RESTORATION & SMARTER ROAD DESIGNS TO BENEFIT REEF

In an effort to the improve water quality of Gladstone's Great Barrier Reef catchment area, Gladstone Regional Council has launched two separate conservation initiatives: a pilot vegetation restoration project at Tigalee Creek and the Local Government Association of Queensland's (LGAQ) Cleaner Road Runoff Project.

## TIGALEE CREEK RIPARIAN VEGETATION RESTORATION

With native plants known to have a direct positive impact upon the health, water quality and ecosystem of waterways, the Tigalee Creek vegetation restoration project aims to restore riparian vegetation along a section of the local creek and in turn, reduce sediment and other pollutants.

Led by Council's Parks, Biosecurity and Environment and Conservation teams, the project involves a combination of weed control, reduced moving along creek banks and planting of an additional 650 native plants with the help of Conservation Volunteers Australia.

Council Conservation Officer, Emily Fehlhaber explains that benefits of regenerating native vegetation are far-reaching, helping not only to improve the water quality of the creek itself but also the Great Barrier Reef catchment.

8 | 2022 STEWARDSHIP REPORT

Gladstone Regional Council is one of five local councils participating in the project by conducting research to better understand the loss of fine sediments from unsealed roads during rain events and its impact on water quality.

"The project aims to understand the factors that drive erosion by trialling various drainage designs and then measuring the amount of sediment that is lost over the two-year project period," explains Cr Darryl Branthwaite, GHHP Management Committee Member.

"We've established seven sediment monitoring sites in the test area along Ragian Station Road and each site has a different combination of roadside drainage and surface treatment.

"Sediment samples from each will then be captured and analysed after major rainfall events." The results from this project will not only benefit the Reef, but also help improve best practices for road designs and identify materials that will help prolong the life of the road, reducing angoing maintenance and rehabilitation costs.

The Cleaner Road Runoff Project is funded by the Renership between the Australian Government's Rener Trust, the Great Barrier Reef Foundation and LGAQ with support from Griffith University, Institute of Public Works Engineering Australasia, Queensland (IPWEAQ), Department of Environment and Science, Office of the Great Barrier Reef and World Heritage, Bundaberg Regional Council, Whitsunday Regional Council, Isaace Regional Council, Cassowary Coast Regional Council and Gladstone Regional Council.

> LEARN MORE ABOUT THE TIGALEE CREEK PROJECT





living
SEAWALLS
GLADSTONE PORTS CORPORATION



In a busy multi-commodity port such as Glodstone, seawolls are essential for protecting cargo ships, marine and port infrastructure, recreational boots and fishing vessels, and coostal community infrastructure from the

"By reducing the amount of sediment and pollutants that enter the waterway, we're improving the water quality that enter Gladstone Harbour and ultimately the Great Barrier Reef actohment, preventing pollutants from adversely impacting cord health and the reef's maintee coxystem." she says.

"Native trees and plants also play an important role in preventing erosion and providing habitat and corridors for wildlife that live in the area."

Council will now monitor the area throughout the project to ensure additional controls won't be required. The project results will be finalised in March 2023 and, if successful, will be a guide for future revegetation projects throughout the region.

NEW ROAD DESIGNS SET TO

RESULT IN CLEANER RUN OFF

According to the 2017 Scientific Consensus Statement published by the Queensland Government, fine sediments are one of the three greatest water quality risks to the Creat Barrier Reef, reducing available light to seagrass beds and inshore coral reefs.

With an estimated average of 25mm of silt washing off the top of the 38,000km of unsealed roads in the Reef catchment area, the LGAQ has launched the Cleaner Road Runoff Project, which alms to develop better road design practices to protect the Great Ratio Pool.

Gladstone Ports Corporation (GPC) and researchers from CQUniversity are now investigating the viability of incorporating nature into port infrastructure, through the creation of "living seawalls" in an effort to suppor

Sponsored by GPC and OQUniversity, PhD candidate and Ecological Engineering scho arship recipient. Rory Mulloy, is one of two researchers driving the trial project that is set to commence by the end of 2022.

Rory soid the aim of the project was to find a way for marine construction projects to have a positive impact on local habitats.

"The aim of this project was to essentially to come up with a solution that allowed coastal development in a part to have a beneficial and sist an hable outcome. That's wity we investigated the viability of creating new, intertidal sediment habitas and instal ling these structures adjacent to land reclamation areas."

Initially, the research focused on finding the most suitable structure for the physical barrier, called: "groynes". The groynes are designed to reduce tidol flow, which will allow natural sed ments to accumulate around the seawall to create new honistre.

"Numerical modelling was used to identify the most viable and sustainable solution for the marine environment." Park said.

"We discovered that regularly spaced projections constructed out of rock and placed perpendicular to the shore would be the most suitable for slough the first of sea water in the area — which will allow sed ment to accumulate and new napitats to establish.

"We then used this information to design the "living seawall" concept and then we selected the initial trial oreas for the project."

Co-researcher Rodrigo Z'lleruelo, who is a PhD condidate and Environmental Economics scholarship recipient, said the trial project would provide socioeconomic value to the Glodstone community, via the callection and assessment of survey data about the value of the ecosystem services that the new hobitats would sovide.

"Using ecological economics to assess how the community values different second project options — and the services that secondis generate – provides crucial insight into the economic value of this sustainable a ternative and allows various options to be evaluated," Radirgo said.

66

THE AIM OF THIS PROJECT WAS TO ESSENTIALLY COME UP WITH A SOLUTION THAT ALLOWED COASTAL DEVELOPMENT IN A PORT TO HAVE A BENEFICIAL AND SUSTAINABLE OUTCOME.

"The ultimate goal is to provide information that can aide policy development or review that maximise benefits to our community."

Construction of the living seawal s will commence in November 2022, before initial trials commence at the end of 2022 to establish new mangrove, seagrass and syster habitats at a site located at Fisherman's Landina.





PAGE 10: Researcher Rary Mulloy inspects mangroves. PAGE 10, RIGHT: Researchers conduct a field expedition via kayak to inspect the existing man-mode seawail structures.

2022 STEWARDSHIP REPORT | 11



For the past two decades, Gladstone Ports Corporation (GPC) has worked closely with marine researchers to undertake a long-term, annual seagrass monitoring program throughout Gladstone Harbour

Funded by GPC, the monitoring program forms part of GPC's commitment to the Port of Gladatone Long Term Maintenance Dredging Management Plan (LMDM). The LMDMP is a requirement of the Australian Government which, in conjunction with the Queensland Government, requirets maintenance dredging operations that keep the narbour's channels and berths at navigable depths for international shipping.

This year, the monitoring program reached a major 20 year milestone, having been running since 2002.

Dr Megan Ellis, GPC's Environment Specialist, said researchers from James Cook University's (JCU) TropWATEX research centre had worked in partnership with GPC to monitor and report upon the health of seagrass meadows during the peak growing season each year, which runs from October to November.

12 I 2022 STEWARDSHIP REPORT

The data we collect, analyse and utilise in our marine monitoring programs supports all marine animals in the harbour, and helps GPC to sustainably manage port operations," Dr Ellis said.

THE MONITORING PROVIDES AMBIENT DATA FOR GPC TO ASSESS THE HEALTH OF SEAGRASS MEADOWS AND MEASURE ANY POTENTIAL IMPACTS ON THE MARINE ENVIRONMENT.

The partnership between the university and GPC is an important part of the broader work that GPC does throughout Gladstone Harbour.

"The monitoring program is a baseline, ambient program to assess the health of the seagrass meadows, which in turn informs sustainable port management," Dr Ellis said.

"As part of the program, seagrass meadows are assessed for changes in three metrics: biomass, area and species composition."

JCU Associate Professor of Marine Biology & Principal Research Scientist, Dr Michael Rasheed, who has worked on the program since its inception, sold seagrasses were considered significant receptors of the health of marine ecosystems.

"Seagrasses are flowering marine plants that produce flowers under water. The flowers pollenate under water and also produce a fruit, which contains seeds," Dr Rasheed said.

"Seagrasses are so important to the health of the harbour and a key food source for green turtles. They're also the only food source for dyagong. That's why their presence in the harbour supports blodiversity, fisheries resources, and threatened species."

"All seagrasses need light to survive and grow. However, they are vulnerable to reductions in sunlight, sedimentation and eutrophication, and can be affected by sediments, nutrient levels, temperature changes, storms and land-based flooding events."

Michael and his team of researchers have identified six species of seagrasses growing throughout the harbour, with each species requiring different growing seadthing.

"When we started the program, we did a detailed survey of where the seagrasses were located and the different types of seagrasses that were in the harbour, and then designed a monitoring program to understand how healthy the seagrasses were and to be able to report on that annually." Dr Rasheed said.

From 2009 to 2011, the study also looked at light requirements for seagrasses in Gladstone Ha

"We found out what the right levels of light were for each species and provided this information to GPC," Dr Rasheed said, "Now, GPC use this data routinel," to continuously monitor their port operations and channel dredging programs to ensure that light requirements for seagrasses are met."

PC CEO Craig Haymes said GPC's investment in the annual monitoring program and involvement in the Gladstone Healthy Harbour Partnership (GHHP) were a priority for GPC, as custodians of the Port of Gladstone.

"Our long-term focus on the monitoring program shows that GPC regards the health of Gladstone Harbaru as a priority." Mr Haymes said "GPC provides the data from the seagrass monitoring program to GHHP for publishing in its annual Gladstone Harbaru Report Card."

Mr Haymes said partnerships between science and industry were critically important to GPC's port

"Working together, we can come up with solutions that help GPC to operate in a sustainable way that protects the marine environment, while delivering benefits to the community."

watch THE RESEARCH BEING UNDERTAKEN FIRST-HAND







PAGE 12, LEFT: Researchers from JCU's TropWATER undertake monitoring via helicopter. RIGHT: Local seagrass meadow

2022 STEWARDSHIP REPORT | 13

five-year QAL ENVIRONMENTAL **IMPROVEMENT** STRATEGY WRAPS UP

Producing over 3.7 million tonnes of alumina each year, Queensland Alumina Limited (QAL), is the world's 4th largest alumina refinery and has been an integral part of the Gladstone community for over 55 years. In a bid to continuously improve their overall footprint, CAL committed to a \$460M 5-Year Environmental Stewardship and minimise their overall footprint, CAL committed to a \$460M 5-Year Environment Strategy (5-YESI that will significantly reduce the environmental risk profile.

Commencing in 2018, the strategy consists of Commencing in 2018, the strategy consists of 60 individual capital improvement projects that demonstrate the refinerly a commitment to reducing the risk of a process incident impacting the surrounding environments across six key focus areas; air quality, adour, noise reduction, loah amonagement, water management and culture.

The works have seen more than 80 additional contractors per month being employed on site and tens of thousands of hours invested into researching and developing new technologies and processes over the past four years. While some projects such as replacing the alumina conveyor with a sealed in side to eliminate airborne admininate durithorne admininate from the remarks of the search of the season of the se The works have seen more than 80 additional

With the overall project due to be complete towards the end of 2023, a brief overview of some of the key 5-YES achievements across each focus area is provided below.

## AIR QUALITY

AIR QUALITY
A total of \$40M was invested across nine separate projects. Two of QALIs four caustic storage tanks were upgraded. A new woold to wet tanks system was installed to reduce alkali emissions on-site and on extensive network of alkali monitoring stations have been set up around the refinery and surrounding areas. Reducing dust emissions is equally peromount when it comes to improving air quality, in addition to the new \$4.5M air slide alumina conveyor, a new conveyor woshing station has aloo been built to remove residual bousted dust from the conveyor offer its unloaded onto the bauker stockplie, alongside other coal dust suppression projects.

Although the adour produced by QAL poses no known threat to human health or the environment, QAL recognises that it is unpleasant for the community members who experience it. As the adour is produced by numerous sources within the refinery, the 5-YES approach was to engineen rew solutions that target the sources with the largest impact, such as incinerating odorous grases from the digestion units using a Thermal Oxidiser Odour Destruction unit.



2022 STEWARD SHIP REPORT | 15

#### NOISE

QAL have implemented a 'Buy Quiet' program, where quieter equipment is selected and installed when replacements are required. Where this sin't feasible, new noise management strategies have been developed, such as a new tank hydroblasting maintenance strategy where works are only conducted during the day and noise levels are continuously monitored.

#### WATER

95km of old wastewater line was removed with new and improved piping installed to ensure the waste lines remain safe for years to come. This project included replacing the mud line from the refinery, over South Trees Inlet to the Residual Disposal Area, costing a total of \$40m.

## LAND

The refinery committed to a complete overhaul of its drainage system and bunded catchment areas to prevent liquor contominating the soil and water beneath the refinery. Half a million dollars was spent on remediating 64.5 meters of drains.

#### CULTURE

COLITORE

All is committed to ensuring all employees and contractors have adequate controls in place to prevent environmental incidents when conducting everydy tasks. The refinery's environment committee have also implemented several initiatives including supporting Containers for Change, earply and batter veryeling, installing new planter boxes made from recycled materials and switching all photocopy paper to 100% recycled.

PAGE14: QAL Specialist - Environment undertake routine environmental inspection. PAGE15:5-YES investment commitment by focus area. RIGHT: QAL Superintendent and Specialist - Environment conduct water quality monitoring.

16 | 2022 STEWARDSHIP REPORT



## fisheries habitat RESTORATION PROGRAM RAMPS UP IN GLADSTONE HARBOUR

FITZROY BASIN ASSOCIATION & CQUNIVERSITY

Healthy oceans and marine life rely on seagrass. Although Gladstone Harbour meadows are currently in a state of recovery offer the negative impacts of flooding in 2013, there has been a 50% reduction in seagrass meadow cover along the Capricorn and Curtis Coasts over the last 20 years. Moreover, seagrass meadows across the globe are becoming smaller, more fragmented or disappearing completely.

To address this issue, a partnership collective of Fitzroy Basin Association, CQUniversity, Konomie Island Environmental Education Centre, Woppaburra TUMRA and members of the Central Queensland flishing community are working together to restore saggrass meadows around Curtis and Konomie (North Keppel) Islands.

Seagrass ecosystems provide environmental services such as protection from coastal erosion, support of marine biodiversity, carbon sequestration, sediment and nutrient entrapment, as well as provision of nutrient entrapment, as well as provision and recreational fisheries.

The Fisheries Habitat Restoration Program has had overwhelming support from the Gladstone community, in particular the Gladstone Sports Fishing Club.

66

TO DATE, 132 VOLUNTEERS HAVE CONTRIBUTED 1,141 HOURS (OR 142 DAYS) TOWARDS SEAGRASS TRAINING AND RESTORATION EFFORTS IN GLADSTONE HARBOUR, INCLUDING THE COLLECTION OF OVER 400,000 SEEDS.

This program is a fantastic example of how actions -no matter how small - can make a big difference. Given the right conditions, one seagrass seading can grow to cover one hectare of the seafloor. Similarly, one empowered community member can make positive changes and actions that tipple out across the region and connected oceans.

To learn more about this ongoing program or other regional on-ground action visit www.fba.org.au





 $\textbf{\textit{ABOVE:}} \ Local \ volunteers \ support \ the \ \textit{Fisheries} \ \textit{Habitat Restoration Program}.$ 

18 | 2022 STEWARDSHIP REPORT

022 STEWARDSHIP REPORT | 19











TOP. AlProf Linda Pfeiffer with students from Gladstone
West State School. LEFT: 'Odin' the turtle being released
back into the ocean. MIDDLE RIGHT: The debris collecter
from the students' beach cleavage, BOTTOM RIGHT: The
students tour the Quoin Island Turtle Rehabilitation Centi

# The local facility TEACHING THE NEXT GENERATION TO PROTECT THE HARBOUR

AUSTRALIA PACIFIC LNG & CQUNIVERISTY

When it comes to environmental education, it's vital that the next generation are given the opportunity to access hands-on learning experiences so they can foster a love for looking after our local waterways from a young age.

This is exactly what the team at local STEM education facility, STEM Central, are alming to do in partnership with industry stateholders and local environmental organisations. Sponsored by Australia Pacific LNG and operating out of a purpose-built facility at CQUInivestify in Gladatone, STEM Central facility at a range of Science, Technology, Engineering and Maths (STEM) programs for children of all ages and backgrounds. Environmental education is a key component of these programs with the team recently running their annual full-lday excursion to Quoin Island for Year's and 4 students from the Burallighn Weiber program at Gladatone West State School.

After a short farry ride to the island, the students visited the Quoin Island Turtle Rehabilitation Centre where they received a guided tour of the centre, learnt about how the turtles are rehabilitated and had the special experience of watching a turtle be released back into the ocean. The students then also received a demonstration from the Native Bec Club where they were able to level the beehives and gain an understanding of the unique role native bees play in pollinating another plants, many of which can't be pollinated by introduced bee species.

The students ended their day by participating in a beach clean-up in partnership with the Tangaroa Blue Foundation, an Australian-wide not-for-profit organisation dedicated to the removal and prevention of marine debris in our waterways. The collected debris was used as an opportunity to educate the students about marine litter and the adverse effects this debris has on our waterways and sea creatures.

Australia Pacific LNG STEM Central Lead, Associate Professor Linda Pfeiffer, says the importance of these environmental education programs cannot be understated.

"The kids that we have coming through our STEM Central pragrams are the next generation of people who will be responsible for making sure our waterways, habitats and refs are preserved for years to come." Linda explains. "That shy it's really important that the students of Gladstone are made aware of all the programs and initiatives that are out there to protect the health of the harbour and the little things that they can do like putting rubbish in bins or collecting any litter they see lying around to start making an impact now."

"The sooner they understand just how important it is and develop a passion for wanting to care for our environment, the better off our future will be."

2022 STEWARDSHIP REPORT | 21



Seagrass meadows are one of the most important habitats in the Great Barrier Reet, providing food, shelter and nurseries for many marine animals that coult the Gladstone region home, including turtles and dugongs. Yet with the reef's seagrass meadows becoming increasingly under threat, including those located around Curt's Island, Shell QGC's business staff volunteered to lend a hand to a vital Seagrass Restoration Citizen Science project run by CQUINversity's Coatal Marine Ecosystems Research Centre (CMERC).

21 staff attended the Seed Collection Day, helping to collect seagrass flowers and seeds for use in angoing habitat restoration research programs. Project lead, CMERC's Associate Professor Emma Jackson, says that the collection day gave staff the opportunity to learn about the value of seagrass habitats first-hand.

"The citizen science projects are all about encouraging community members to take an active role in protecting the health of our coastal waterways and promoting the value of these habitats to the local community, so it was fantastic to see the team from Shell play a role in that," A/Prof Jackson explains.

66

IT'S CURRENTLY PEAK
COLLECTION SEASON AND WE
RELY ON ORGANISATIONS LIKE
SHELL AND OTHER MEMBERS OF
THE COMMUNITY TO VOLUNTER
THEIR TIME TO COLLECT FLOWERS
AT THE DIFFERENT COLLECTION
EVENTS WE RUN DURING THE
YEAR.

CMERC's seagrass flowering collection events are proudly supported by the Queensland Government—Queensland Citizen Science Grants. The seeds collected are utilized in research and restoration trials to develop techniques for large scale seed-based restoration of seagrass. Seed based restoration helps to maintain genetic diversity and minimize impact on donor meadows.

For Shell staff members, the day began with a tour of CMERC's Gladstone-based facility, which is the only coastal and marine research facility based in Central Queensland and features world-class research equipment and laboratories. Here, staff learned about the seagrass restoration project and the importance of seagrass in maintaining the reef's biodiversity before travelling to the south end of Curtis Island to get their hands dirty. The team assisted A/Prof Jackson in collecting the flower seeds from the seagrass meadows and making seed balls ready for dispersal, collecting approximately 20,000 flowers.

The collected flowers are then brought back to CMERC where the seeds are and used in CMERC's ongoing restoration trials and research on seed storage, germination, viability and seedling survival.

Krishna Venkatesan, Shell QGC's Asset Manager Midstream hopes that their involvement in the collection day is just the start of their ongoing involvement with CMERC.

"We're always proud to partner with local community that help to protect and preserve the local environment and the work that CMERC is doing to help restore seagrass habitats is vital to the health of the Gladstone Harbour."

ALL: Shell QGC's business staff collect seagrass flowers or Curtis Island to assist CMERC's ongoing seagrass research








2022 STEWARDSHIP REPORT |

22 | 2022 STEWARDSHIP REPORT

# responsibly MANAGING ASH WASTE



Although it's common knowledge that ash is by-product of the combustion of coal, what is perhaps lesser known is the efforts that Gladstone Power Station (1975) goes to recycle as much of this ash as possible for community benefit.

Gladstone Power Station's Fuel and Ash Superintendent, Mark Fleming, explains that the station has environmental management systems in place to manage and recycle the two types of ash waste that the power station generates.

"The ash comes along pipelines to us in both a dry and a wet product, both of which end up being recycled and reused for different purposes," says whark. "The dry product, the fly ash, is collected into a big silo area on-site where it's then transferred into trucks and actually ends up being used to make concrete by Cement Australia."

"The process for treating the wet product, the ash placement water, is a lot more involved but essentially it gets pumped into bunds where the ash settles out and is eventually used for reclaimed land."

Monitoring the quality of any water runoff and the quality of water in the nearby creeks and rivers is also a major priority.

"All of the water run-off from the area is tested and monitored daily along with any ground water runoff and storm water. We go to great length to ensure that any water that goes back into the Calliope River is pure and has been sufficiently filtered," Mark

### GPS'S ASH PLACEMENT WATER MANAGEMENT PROCESS



## STEP ONE:

The Ash Slurry is pumped along the ash lines into a man-made detention pond called a bund.



STEP TWO:
Here, the gain settles out and the water
is purified before the bund is dewatered
and the purified water is pumped back
into the Calliope River. The system not
only separates out the as h but also
acts as a set of lungs that filter out any
unwanted solids from the water itself.
This quality of the water is sested and
monitored consistently by the GPS
team.



STEP THREE: The remaining ash solids are transferred into trucks and used for local land reclamation. "We ensure the finished product is suitable for revegetation so that when we've placed the ash, we can give it back to the community as place that can be utilised to benefit the growing town of Gladstone," says Mark.



WE ENSURE THE FINISHED PRODUCT IS SUITABLE FOR REVEGETATION SO THAT WHEN WE'VE PLACED THE ASH, WE CAN GIVE IT BACK TO THE COMMUNITY AS PLACE THAT CAN BE UTILISED TO BENEFIT THE GROWING TOWN OF GLADSTONE.





LEFT: The Gladstone Power Station, situated alongside Calliope River. BOTTOM: Gladstone Power Station's Superintendent - Fuel and Ash, Mark Fleming, inspects the water quality of the nearby creeks and rivers.



2022 STEWARDSHIP REPORT | 25

# funding initiatives WITH LONG-LASTING IMPACT

Boyne Smelters Limited (BSL) has been a proud community member for more than 40 years, providing financial and in-kind support for programs, events and initiatives that contribute to improving the liveability, sustainable development and promotion of environmental sustainability in the Gladstone region.

BSL General Manager, Lesley Bryce, says that BSL are committed to contributing to a circular economy and funding initiatives that will have a long-lasting environmental impact.

"BSL aluminium is infinitely recyclable and we are here for future generations. I am excited to see what the future has in store for us," says Lesley.

Below is a snapshot of some of the initiatives undertaken during the 2021-2022 financial year.

### ALUMINIUM STEWARDSHIP INITIATIVE (ASI) FOUNDERS AND MEMBERS

MEMBERS

RIO Tinto are founders and active members of the Aluminium Stewardship Initiative (ASI), and were the first aluminium producer to have our product ASI-certified as responsible throughout its lifecyte. They continue to actively participate in the review of the ASI standard on biodiversity and ecosystem services, contributing knowledge and experience that they have gained on the ground at operations around the world.

## BSI, CARING FOR CLOWNEISH

BSL is proud to support the Boyne Island Environmental Education Centre (BIEEC) to deliver the BSL Caring for Clownfish and BSL Bee Sustainable environmental programs.

Since 2019, BSL has sponsored BIEEC's BSL Caring For Clownfish program to support the clownfish breeding program. The innovative program takes positive environmental stewardship action by addressing the overharvesting of wild Clownfish off reef environments. Through a Clownfish captive breeding activities established at the Centre, students and community are provided a hands on learning opportunity centred around sustainable fishing and reef health, beyond the capacity of the classroom.

Approximately 2,800 students participate in the program each year through day visits to BIEEC and community events.

## BSL BEE SUSTAINABLE PROGRAM

BSL also proudly sponsors BIEEC's BSL Bee


The BSL Bee Sustainable program is an educational program structured much like the BSL Caring For Clownfish program and educated students and the community on the role of native bees in pollination and plant health.

Students and the community participate in learning activities to understand the important role of bees in pollination and plant health in our environment.



is aluminium ready to be loaded for export from the Gladstone Wharf. LEFT: BSL's aluminium proc certified. MIDDLE RIGHT: BSL's caring for clownfish program educates over 2,800 students a year BOTTOM RIGHT: A black clownfish lays its eggs as part of the breeding program. TOP: BSL's alun

26 | 2022 STEWARDSHIP REPORT





po@ghhp.org.au | www.ghhp.org.au PO Box 1319, Gladstone, Queensland, 4680

