


## Fitzroy Basin Association Inc.













The Fitzroy Region

One of the most variable climates in the world

~ twice the area of Tasmania (156,000 km²)

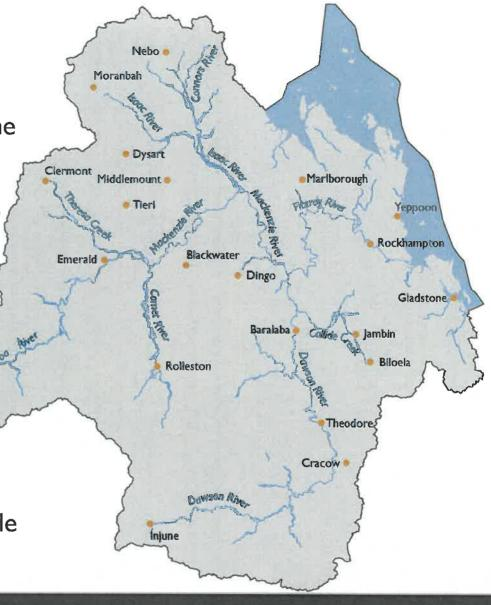
Diverse land types and land uses

2<sup>nd</sup> largest river system in Australia

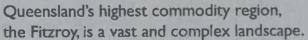
Largest catchment draining into the Great Barrier Reef lagoon

Overlaps 12 local government areas

And home to more than 235,000 people







Abundant and diverse in productive industry, this region is an economic powerhouse, contributing to livelihoods across the country.



3.2 million



80% of land in the region is managed by farmers and graziers



6075
native plants and animal species thrive in the Fitzroy region



263 rare or threatened species



1/3 of Queensland's wetlands – that's approximately 8,534 wetlands



Great Barrier Reef islands



74% of Queensland's active coal mines



Home to the

3rd largest

coal exporting terminal
in the world

Moranbah

St Lawrence

Dysart Marlborough

Clermont Middlemount

Capella

Rockh

Emerald

Blackwater

pringsure

Rolleston

Theodore

Mount

The largest river system on Australia's eastern seaboard, spanning from Nebo in the north, to Wandoan in the south—this area is equivalent to the distance between Canberra and Melbourne.



protected areas of

significant wetland

townships, settlements & urban areas

intensive dryland & irrigated cropping

grazing landscape

significant military zone

mining activities

Gladstone major drainage lines

Rockhampton

Brisbane



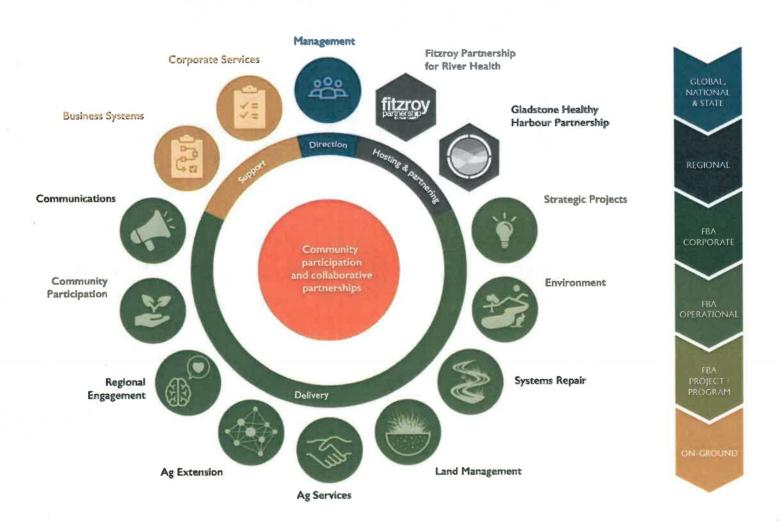
## We are the PEOPLE

## shaping the ENVIRONMENT

of the FUTURE

## FBA Structure / Governance

FBA's Board and Membership represent a diverse cross-section of our community You can find them at <a href="https://www.fba.org.au">www.fba.org.au</a>



### Our organisation

- Offices in Rockhampton, Gladstone, Theodore and Emerald
- Skills based board
- Profit-for-purpose community based organisation
- Part of a national network of NRMs
- Various investors and programs
- Redefining our strategy, goals and value proposition



## Our goals

Lead regional connection and collaboration

Leverage knowledge, science and partnerships

Create value through people and solutions

### Key plans under review

Regional NRM Plan - CQSS:2030

Fitzroy WQIP:2015



## WE ACHIEVE LONG-TERM SUCCESS THROUGH YOUR INVESTMENT AND OUR...

Extensive and trusted networks



Credible science and expertise



In-depth understanding of the Fitzroy Region



20+ years of continuous improvement



Partnerships and alliances

Education

Advocacy

Community Engagement

Investment

Innovation



Our current programs


- Sustainable Agriculture Practices
  - Change processes
- Water quality improvement
  - Streambank remediation
  - Gully erosion control
- Protecting Species and Habitats
- Community participation
  - Citizen Science, Education,
     Capacity Building (grants) and
     Behaviour Change





Landholder programs

- Reef Trust 1,2,3,4
- Great Barrier Reef Foundation (GBRF)
- Farm Advisory Service
- Agriculture Extension Networks
- Sustainable Agriculture Practices
- Pest Management (Qld Feral Pest Initiative)
- Reef Regulations GRASS program (Grazing Resilience and Sustainable Solutions)
- Brigalow Offsets





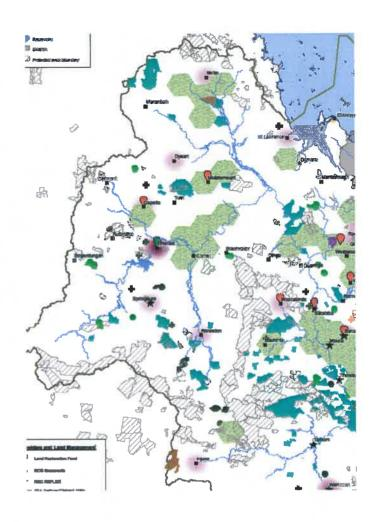
# Enviro programs and community projects

- Team Turtle CQ
- LMAC Drain Buddies
- Regional Land Partnerships (RLP) Coastal Ecosystems
- Community Grants
- Cats Claw Creeper Biocontrol (Jewel Beetle) Nursery
- Gidarjil participation in projects
- Stakeholder engagement and representation (eg. Air Quality, CPMG)





- Regional planning and feedback
- Pest Management
- Indigenous engagement
- Species and Habitats
- Community events and capacity building
- Drought Resilience
- Land Management including Landcare support (RALF)





#### **REGIONAL NRM PLANNING**

Starting with extensive community consultation to develop the first NRM plan for the region, FBA launched Central Queensland's Sustainability Strategy in 2000. It was extensively reviewed and re-written in 2004 and launched as CQSS2. After a decade and indepth industry and community consultation the plan was further refined and 2014 saw the launch of CQSS:2030. The plan, its relevancy and regional delivery progress is reviewed by FBA every five years. In addition to a regional strategy to achieve sustainability, FBA orchestrated the region's first Water Quality Improvement Plan (WQIP:2015) and reviews and reports on regional progress against targets every five years.



Soil



Groundwater



Rivers & Wetlands



Marine Ecosystems



Terrestrial Ecosystems



Climate & Air





# Gladstone Healthy Harbour Partnership

- FBA is a partner in GHHP (and also the Host)
- Independent reporting of health of water quality in the Harbour
- Annual report card includes Environmental, Social, Economic and Cultural indicators
- · Network of water health reporting along the coastline



## Cats Claw Creeper BioControl

Facility
Breeding Jewel Beetles for release in Boyne Valley & Boat Creek Cats Claw
Creeper infestations

Reduces plant vigor and seed set

- ✓ Gidarjil Skilling Queenslanders for Work program
- ✓ Dedicated community volunteers
- ✓ GRC Biosecurity & Pest Management support

https://www.fba.org.au/community-comes-together-to-fight-cats-claw/









Fitzroy Basin Association Project



## Drain Buddies

- Stage | complete
- Stage 2 underway
- Synergies with other projects
  - GRC DES litter reduction project with Reef Guardian Schools
  - CQU Microplastic research
  - Qld Litter & Illegal Dumping Framework
  - Regional Report Cards FPRH
     & GHHP



#### What's Down Gladstone's Drains?

Fitzroy Basin Association (FBA), with the help of several local community groups and volunteers, have audited nine drains in Gladstone over 12 months

#### This is the data...





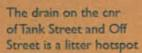


6,759 cigarette butts -That's | 30 butts every week

281kg of litter and 11,768 items removed from Gladstone drains

The Sept - Nov 2019 period recorded 43% of the total litter over 12 months







This drain collected 3,218 items over 12 months




That's 57% more than the 2nd worst drain in Gladstone!



### Team Turtle CQ

- Volunteer beach monitoring (and training)
- Facing Island resident engagement
- GPC support
- Gidarjil engagement
- Signage & community based social marketing



#CQBEACHSAFETY









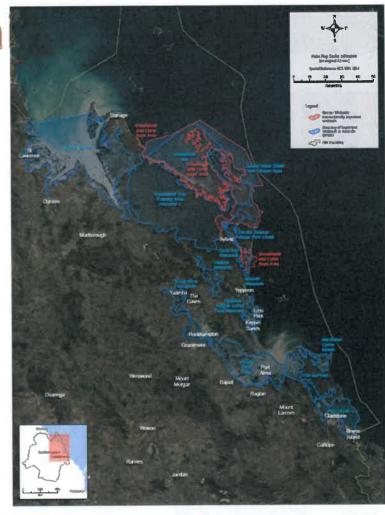


## Regional Land Partnershi Coastal Ecosystems

Three-year program ending 30 June 2023


Project deliverables in the Gladstone Region:

- Feral animal control (pigs and foxes)
- Weed control
- Marine debris removal
- Indigenous engagement
- Fauna, flora, pest and weed surveys (100+)





## This year we celebrate Team Turtle CQ

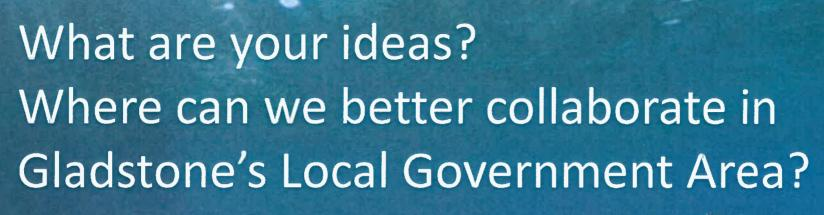




# You may not know we are also involved in....

- Fitzroy Regional Resilience Strategy
- Tree Planting
- Nutrient Recycling
- Rookwood/ Sunwater
- Research FBA partners with universities and government agencies to link science to on-ground action
- Trials Partner with industry and industry leaders to test and promote practical solutions (eg. Pasture dieback)
- Carbon Offsets
- Reef Credits









## Sign up to our email newsletter and receive our latest news and events

fba.org.au/connect-with-fba/



## Tree Planting

- Targeting 200,000 trees per year in Fitzroy Basin
- Identify credits or offsets for the trees or habitat
   established as income to the landholder
- Develop the capacity locally to regenerate endangered and threatened species and identify climate analogues
- A successful program with multiple benefits will likely have ongoing funding and landholder interest







### Streambank restoration at Yaamba

#### AIM

Stabilise 1.2km of the Fitzroy River which lost 266,000 tonnes of sediment (and 20m of bank) during and after STC Debbie in 2017

#### SOLUTION

1,742 log piles (6-10m long) to slow and eddy water flow

Jute mesh and revegetate reprofiled bank (70,000 natives)

I.2km stock exclusion fencingOngoing monitoring and maintenanceCoordinated pest control aerial shoots

#### OUTCOME

90,000 tonnes sediment savings annually



