FORMAL TRAFFICABLE PATHWAY

TRAFFICABLE BRIDGE



"VISTA" TO INFORMATION CENTRE & CAFE

ROADWAY THROUGH TO — WESTERN PART OF BOTANIC GARDENS

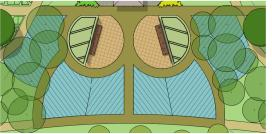
745m<sup>2</sup>

## MASTER SITE PLAN

1:1000



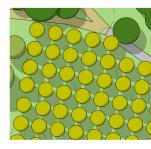
COMMUNITY PERMACULTURE GARDEN (RAISED GARDEN BEDS, ETC...)



DEMONSTRATION GARDENS PRECINCT. "OWL" MOTIF INTENDED TO DISPLAY THE APPLICATION OF LOCAL NATIVE PLANTS IN A RESIDENTIAL SETTING.



FEATURE TOPIARY ARTWORK AT ENTRY "OWL"



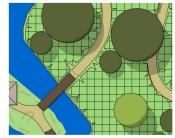
EXPERIMENTAL GARDEN INTENDED FOR THE TESTING OF NATIVE PLANTS FOR USE AS STREET TREES, ETC...



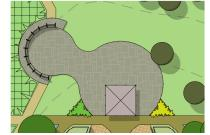
MASTER PLANNING CREATES
OPPORTUNITY FOR "VISTAS" VISUALLY
LINKING NEW AREA WITH EXISTING
GARDEN LOCALITIES



FEATURE TOPIARY ARBOUR AS A GATEWAY TO THE PICNIC AREA



SOUTH PACIFIC FLORA LINK - DISPLAYING PLANTS CONSISTENTLY FOUND IN DIFFERENT PACIFIC LOCATIONS




GAZEBO PRECINCT - FEATURE DECOMPOSED GRANITE GATHERING AREA LINKING GAZEBO (8m x 8m) WITH LOCALITY COMPASS






DIMA	THIS INFORMATION REMAINS THE PROPERTY OF STRUXI DESIGN PTY LTD. AUTHORITY IS GRANTED FOR ONCE ONLY USE BY THE CLIENT AT ONLY THE SITE ADDRESS AS NOTED. UNAUTHORISED REPRODUCTION IS PROHIBITED BY LAW.
5	USE DEFINITION
ı	PRELIMINARY - THE SHEET HAS BEEN ISSUED FOR PRELIMINARY USE ONLY. IT IS NOT TO BE USED FOR CONSTRUCTION.
Š	CONSTRUCTION - THE SHEET HAS BEEN ISSUED FOR CONSTRUCTION, SUBJECT TO CONDITIONS OF BUILDING AND DEVELOPMENT APPROVAL
	THIS SHEET MUST BE READ IN CONJUNCTION WITH ALL OTHER

U	DHAWINGS, SPECIFICATIONS, SCHEDULES AND THE LIKE.
	CIVIL
s	STRUCTURAL
CONSULTANTS	HYDRAULIC
Ιğ	ELECTRICAL
Š	MECHANICAL
ľ	LANDSCAPE
U	ACOUSTIC
Ē	<del></del>



MASTER SITE PLAN



STRUXI DESIGN PTY LTD